PRINT

Qn No. 1

Chapter Name: Rithubhethangalum Samayavum

Qn.

2. Each country considers a particular longtitude as a standard meridian for a common time, Why?

Hint.

Each longitude has a different local time. If different places within a country have different times, it may cause confusions and problems. Therefore the longitudinal line passing through the centre of the country, is considered standard meridian. The Local time at the standard meridian is the standard time of that country.

Marks :(2)

Hide Answer

Qn No. 2

Chapter Name: Rithubhethangalum Samayavum

Qn.

3. Explain the importance of Greenwich Line and International Date Line in time calculation.

Hint.

Greenwich line -

- Zero degree longitude.
- Time at Greenwich is considered as the base for world time calculation.

International date line -

- 180 degree longitude.
- Deviated to avoid land areas and to pass through ocean.
- The 24-hour time difference is experienced on crossing this line.

Marks :(3)

Hide Answer

Qn No. 3	Chapter Name:Rithubhethangalum Samayavum
Qn.	
4.Who among the children can first see the rising s	un?
children from Delhi, Kolkata, Mumbai and Chennai	
Hint.	
Kolkata	
	Marks :(1)
Hide Answer	

Qn No. 4

Chapter Name: Rithubhethangalum Samayavum

Qn.

5. How much is the time required for the Indian territory to move past the sun ?

Hint.

- The time required to pass 10 longitude is 4 minutes. (1)
- The time required to pass 30 degree 30 x 4 = 120 minutes or 2 hours (1)

Marks :(2)

QBMS 2/20/22, 5:01 PM

Qn No. 5

Chapter Name: Rithubhethangalum Samayavum

Qn.

8. Why is the Greenwich Line called the Prime Meridian?

Hint.

Time anywhere in the world is calculated based on the Greenwich Line.

Marks :(2)

Hide Answer

Qn No. 6

Chapter Name: Rithubhethangalum Samayavum

Qn.

.Match column B with A

Greenwich Time 6 am - Monday

Α

В

1 30 ⁰ East

A 10 PM Sunday

2 120 ⁰ West B 2 AM Monday

3 90 ⁰ East

C 6.16 AM Monday

4 60 0 West

D 12 Noon Monday

5 4 ⁰ East

E 8 AM Monday

Hint.

1-E,2-A,3-D,4-B,5-C

Marks :(5)

Hide Answer

Qn No. 7			Chapter	Name:Rithubheth	angalum Samayavum
Qn.					
Complete the tal	ble given below	assuming,			
Greenwi	ich Time:Monday	8 AM			
Westward			Eastward		
Longitude	Day	Time	Longitude	Day	Time
30 ⁰	Monday	a	30 ⁰	b	10 AM
C	Monday	5 AM	45 ⁰	d	e
Hint.					
a. 6AM, b. Mo	onday c. 45 ⁰ c	. Monday e. 11 <i>A</i>	AM		
					Marks :(4
Hide Answer					

Qn. Qn. Why is 82% E longitude considered as the standard meridian of India? Hint. Longitudinal Extent of India = 68° East- 97° East. The 82% ° East longitude passes almost

Qn No. 9	Chapter Name:Rithubhethangalum Samayavum
Qn. Which of the following statement is false?	
a. Earth rotates from west to east.	
b.Earth takes 24 hours to complete one rotation.c. In one hour, the sun passes over 4° longitudes.d.The sun rises in the east.	
Hint.	
c. In one hour, the sun passes over 4° longitudes.	
	Marks :(1)
Hide Answer	
Qn No. 10	Chapter Name:Rithubhethangalum Samayavum
Qn. .Which is the latitudinal region where the seasonal char	nges are very obvious ?
Hint.	
Mid latitudinal region(Temperate zone).	
	Marks :(1)

Qn No. 11	Chapter Name:Rithubhethangalum Samayavum
Qn.	
Name the two transitional seasons betwee	n summer and winter?
Hint. Spring and Autumn	
	Marks :(1)
Hide Answer	

Qn No. 12	Chapter Name:Rithubhethangalum Samaya	vun
Qn. Identify the season during which the plants shed their leaves?		
a.winter	b.spring	
c.summer	d.autumn	
Hint.		
d.autumn		
	Marks	:(1
Hide Answer		
IIGC / IIIGWOI		

Qn.
Which season is experienced in the northern hemisphere when sun apparently shifts from tropic of cancer to the equator?

a. Spring b. Summer c. Autumn d. Winters

Hint. b.summer	
	Marks :(1)
Hide Answer	

Qn.

Where is the apparent position of the sun on following days?

a: September 23rd

b: June 21

Hint.
a. Equator

b. Tropic of cancer

Marks:(2)

Qn. Which among the following statements is not related to longitude? a.Time calculation. b.Time zones c.The value increases poleward.

Hint.	
c. The value increases poleward.	
	Marks :(1)
Hide Answer	

Qn No. 16	Chapter Name:Rithubhethangalum Samayavum
Qn. Complete the table given below	
Earth To rotate 15 ⁰ To complete one rotation To complete a revolution	Time required A B C
Hint. A: 1 Hour B: 24 Hours C: 365 Days 6 Hours Hide Answer	<i>Marks</i> :(3)

Qn No. 17

Chapter Name: Rithubhethangalum Samayavum

Qn.

Find the longitude of the place in the Eastern Hemisphere with a time difference of 7 hours from the Greenwich time?

Hint.

One degree longitude = 4 minutes

15 degrees = 1 hour

 $15 \times 7 = 105^{0} \text{ east}$

Marks :(2)

Hide Answer

Qn No. 18

Chapter Name: Rithubhethangalum Samayavum

Qn.

Geetha and Gopu moved $10^{
m 0}$ eastward and westward respectively, What is the time difference between

•

Hint.

The longitudinal difference between them is 10 degrees + 10 degrees = 20 degrees.

1º (degree) longitude has a time difference of 4 minutes.

20 x 4 = 80 minutes (1 hour and 20 minutes)

Time difference 1.20 Hours

Marks :(2)

Hide Answer

Qn No. 19

Chapter Name: Rithubhethangalum Samayavum

Qn.

Write a phenomena that occur on the earth due to the tilt of axis ?

Hint.

Apparent movement of the sun / climatical change /variation in temperature

Marks:(1)

Hide Answer

Qn.

Office hours in Manipur start at 8 am. What is the geographical reason for this?

Hint

Hint.

Manipur is an eastern state.

In the eastern states, daylight starts early and it gets dark early.

Marks:(3)

Qn.

A man started travelling westward from India on Wednesday at 8 am and reached Newyork after 10 hou

Hint.

India - New York Longitudinal Difference
=82% degrees+ 74 degrees = 156% degrees

Time difference = 156^{1/2} x 4 = 626 minutes
(10 hours and 26 minutes)

Time at Newyork when it is 8 am wednesday (IST)=8 am wednesday-10 hour 26 minutes
=9.34 pm Tuesday

Time at Newyork after 10 hours= 9.34 pm Tuesday + 10 hours
= 7.34 am Wednesday

Marks :(3)

Hide Answer

Qn No. 22

Chapter Name: Rithubhethangalum Samayavum

Qn.

Which of the following days is a winter solstice?

- a. September 23 b. March 21
- c. December 22 d. June 21

Hint.

c. December 22

Marks :(1)

Hide Answer

Qn No. 23

Chapter Name: Rithubhethangalum Samayavum

Qn.

What are the seasons experienced in India when the apparent position of the Sun is on Tropic of cancer and Tropic of capricon?

Hint.

Tropic of cancer - summer

Tropic of capricon - Winter

Marks :(2)

Hide Answer

Qn No. 24

Chapter Name: Rithubhethangalum Samayavum

Qn.

What are the reasons for the occurrence of seasons?

Hint.

- Revolution of earth
- inclination of axis
- The parallelism of axis

Marks :(3)

Hide Answer

Qn No. 25

Chapter Name: Rithubhethangalum Samayavum

Qn.

Sun rises in Kerala about 1½ hours after the sunrise in the eastern parts of India. Why?

Hint.

- Earth rotates from west to east
- There is a longitudinal difference of 22^{1/2 0} between Kerala and eastern end of India.

Marks :(2)

Qn.

Find the time difference between the given longitudes.

* 97 degrees east - 68 degrees east

Hint.

The difference between given longitudes is = 29°

1 degree longitude corresponds to 4 minutes

Thus for 29⁰ There is a time difference of 29⁰ x 4= 116 minutes

= 1 hour 56 minutes .

Marks :(3)

Hide Answer

Qn No. 27

Chapter Name: Rithubhethangalum Samayavum

Qn.

The plants sprouting, Mango trees blooming and Jackfruit trees bearing buds. In which season do these usually occur?

Hint.

Spring

Marks :(1)

Hide Answer

Qn No. 28

Chapter Name: Rithubhethangalum Samayavum

Ωn

A cricket match starts in England at 9am Monday .At What time can it be watched live in India ?why?

Hint.

England standard Meridian = 0 degrees (Greenwich Line)

Indian Standard Meridian = 82½ ⁰ East

The Longitudinal difference = 82½ degrees

1 degree longitude = 4 minutes

Time difference = 5½ hours

Time in India =9 am + 5 hours 30 minutes=2.30 pm monday

Marks :(3)

Hide Answer

Qn No. 29

Chapter Name: Rithubhethangalum Samayavum

Qn.

If the statement below is incorrect, rewrite it.

December 22 to March 21 is the spring season in the Northern Hemisphere.

Hint.

December 22 to March 21 is the winter season in the Northern Hemisphere

March 21 to June 21 is the seasonal spring in the Northern Hemisphere.

Marks :(1)

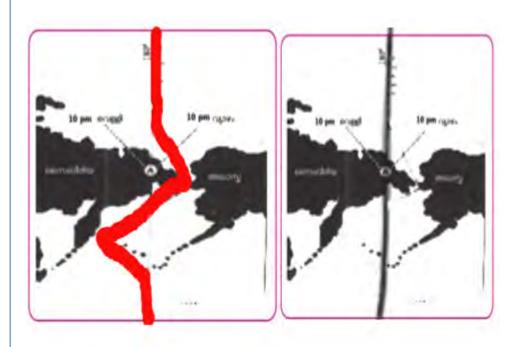
Hide Answer

Qn No. 30

Chapter Name: Rithubhethangalum Samayavum

Qn.

Below are the pictures drawn by Veena and Ravi depicting International Date Line. Which of these is correct? Why?



1. Veena 2.Ravi

Hint.

Picture 1 is correct (Veena)

*International Date Line drawn deviated to avoid the inhabited land areas.

If this line passes through the land, same land area experiences two different days.

Marks :(3)

Hide Answer

Qn No. 31

Chapter Name: Rithubhethangalum Samayavum

Qn.

What change should be made in the calendar for travellers crossing the International Date Line tow

- (a) increase a day
- (b) reduce one day
- (c) 12 hours increase (d) None of these

Hint.

(a) Increase a day

Marks :(1)

Hide Answer

Qn No. 32

Chapter Name: Rithubhethangalum Samayavum

Qn.

February has 29 days once in every 4 years.why?

Hint.

It takes 365 days 6 hours for completing one revolution. Normally 365 days are there in a calender year. Remaining 6 hours in every year is taken together as one additional day in the fourth year.

Marks :(2)

PRINT

Qn No. 1

Chapter Name: Kattinte Uravidom Thedi

Qn.

what are the factors affecting for the formation of monsoon winds?

Hint.

The apparent movement of the sun coriolis force

differences in heating

Marks :(3)

Hide Answer

Qn No. 2

Chapter Name: Kattinte Uravidom Thedi

Qn.

Write the correct statement

- a. Pressure decreases with altitude.
- b. As the altitude increases, the pressure decreases.

Hint.

b. As the altitude increases, the pressure decreases.

Marks :(1)

2/20/22, 5:06 PM	QBMS
Qn. Find the correct statement from those given below.	
a. If the quantity of water vapour is more in a unit volume of	of air, the pressure of that air is high
b. If the quantity of water vapour is more in a unit volume of	of air, the atmospheric pressure will be less
c. When the amount of vapour in the air is high enough, th	e pressure of that air will remain unchanged.
d. If the volume of vapour in a given volume of air is low, t	he pressure of that air is low
Hint.	
b. If the quantity of water vapour is more in a unit volume of	of air, the atmospheric pressure will be less
	Marks

Hide Answer

Qn No. 4

Chapter Name: Kattinte Uravidom Thedi

Marks :(1)

Qn.

List out the global pressure belts? Describe two of them.

Hint.

Equatorial Low pressure Belt, Sub tropical High Pressure Belt, Sub-polar Low Pressure Belt, Polar High **Pressure Belt**

*Equatorial Low pressure Belt-The equatorial low pressure belt is situated between 5° North and South latitudes. As the air in this zone ascends on a large scale, winds are very feable here.

*Polar High Pressure Belt- This zone experiences severe cold throughout the year. As a result, the air remains chilled under the extreme cold that prevails over the Poles, and this contributes to the steady high pressure experienced here.

Marks :(6)

Hide Answer

Qn No. 5

Chapter Name:Kattinte Uravidom Thedi

Qn.

Which is the pressure belt found between the subtropical and polar high pressure belts? Make a note on this pressure belt.

Hint.

- Sub-polar low pressure belt
- This zone is close to the Pole, the air is colder here. Though the cold air remains close to the earth, the air is thrown up due to the rotation of the earth. As a result, low pressure is experienced all along the sub polar region.

Marks :(5)

Hide Answer

Qn No. 6

Chapter Name:Kattinte Uravidom Thedi

Qn.

Explain the cause of the occurrence of high pressure in 30 degree latitudes.

Hint.

The hot air ascending from the equatorial low pressure belt cools gradually and subsides at the sub tropical zone due to the rotation of the Earth.

Marks :(2)

Hide Answer

Qn No. 7	Chapter Name:Kattinte Uravidom Thedi
Qn.	
Why the local wind Harmattan is known as Dr. Harmattan	n ?
Hint.	
On the arrival of Harmattan , the humid and sultry condi	tions of West Africa improve significantly. Marks :(1)
Hide Answer	
Qn No. 8	Chapter Name:Kattinte Uravidom Thedi
Qn.	
Which is the local wind that blows down the eastern slo does this wind help the wheat farming in the Canadian lo	-
Hint.	

Hide Answer

Chinook (1)

Qn No. 9

Chapter Name:Kattinte Uravidom Thedi

Reduces the severity of the cold. (1)

Marks :(2)

Qn. Trade winds blow from the north east in the northern hemispher hemisphere. Why?	e and the southeast in the southern
Hint. *Coriolis effect	
Due to the rotation of the earth, wind deflects towards the right i the left in the Southern Hemisphere.	n the Northern Hemisphere and towards
	Marks :(3)
Hide Answer	
Qn No. 10	Chapter Name:Kattinte Uravidom Thedi
Qn.	
Describe the global pressure belts	
Hint. Equatorial Low pressure belt	
Subtropical High Pressure belts Sub-polar low pressure belts	
Polar High pressure belts	
(To clarify how these are formed)	
	Marks :(6)
Hide Answer	

Qn No. 11

Chapter Name:Kattinte Uravidom Thedi

Qn.

Write the Pressure belt that includes the following longitudes.

La	titude	Pr	essure Belt
а	0 Degree	а	
b	30 Degree	b	
С	60 Degree	С	
d	90 Degree	d	

Hint.

- a) Equatorial Low pressure belt
- b) Subtropical High Pressure belts
- c) Sub-polar low pressure belts
- d) Polar High pressure belts

Marks :(4)

Hide Answer

Qn No. 12

Chapter Name:Kattinte Uravidom Thedi

Qn.

.What are the factors that influence the speed and direction of wind?

Hint.

Pressure gradient

Coriolis force

Friction

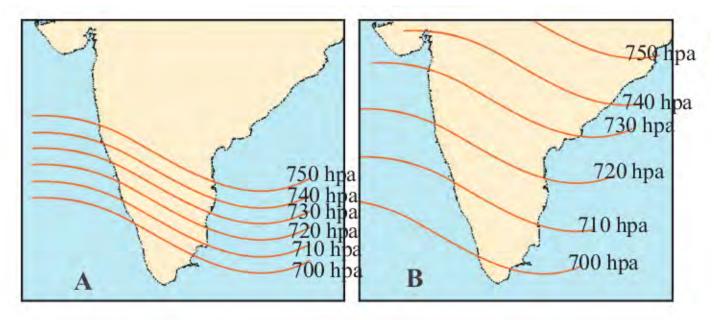
Marks :(3)

Qn No. 13

Chapter Name: Kattinte Uravidom Thedi

Qn.

.The pattern of isobars in two different situations are depicted in the figure 'A' and 'B'. In which of these situations the speed of the wind be higher? Why?



Hint.

- Figure 'A'
- When the isobars are closer, Pressure gradient force will be higher. The pressure gradient is said to be steeper when the pressure difference is more over shorter distances.

Marks :(2)

Hide Answer

Qn No. 14

Chapter Name:Kattinte Uravidom Thedi

Qn.

Complete the flowchart

Hint.

- A. Periodic Winds, B. Variable Winds
- C. Trade Winds/Westerlies/Polar Easterlies.
- D. Loo / Foehn / Chinook / Harmattan / Mango showers / Kalbaisakhi

Marks :(3)

Qn No. 15 Chapter Name: Kattinte Uravidom Thedi Qn. What are Planetary Winds? Write two examples. Hint. Winds forming between global pressure belts Trade Winds, Westerlies, Polar Easterlies Hide Answer

Qn No. 16

Chapter Name: Kattinte Uravidom Thedi

Qn.

The Coriolis Force is a decisive factor that influence the direction of wind. Explain.

Hint.

The winds in the Northern Hemisphere deflect towards their right and those in the Southern Hemisphere deflect towards their left due to the Coriolis Effect. This force increases as it moves towards the Poles from the Equator.

Marks :(2)

Marks :(3)

Hide Answer

Qn No. 17

Chapter Name: Kattinte Uravidom Thedi

What is the reason for the formation of low pressure belt at 60 ° latitudes? By what name is this pressure belt known?

Hint.

• The air is thrown away due to the rotation of the earth.. This results in a pressure drop across the sub-polar region. As a result, low pressure is experienced all along the sub polar region.

Sub-polar low pressure belt

 Marks :(2)

Hide Answer

Qn No. 18

Chapter Name: Kattinte Uravidom Thedi

Qn.

What are the factors that lead to the formation of Global Pressure Belts?

Hint.

- · Rotation of earth
- · Variation in solar energy

Marks :(2)

Hide Answer

Qn No. 19

Chapter Name: Kattinte Uravidom Thedi

Qn.

1

The temperature and the atmospheric pressure are inversely proportional .Explain

Hint.

The air expands when it gets heated. The expanded air is less dense and hence it ascends. This leads to the lowering of atmospheric pressure. On cooling, it becomes dense and descends. As a result the atmospheric pressure increases.

Marks :(2)

Qn No. 20	Chapter Name:Kattinte Uravidom Thedi
Qn. Mention how the south-east trade winds become the south-west	t monsoon.
Hint. Coriolis effect Differences in heating	
	Marks :(2)
Hide Answer	
On No. 24	
Qn No. 21	Chapter Name:Kattinte Uravidom Thedi
Qn. Find the local wind that blows in southern India during the sum	
Qn.	
Qn. Find the local wind that blows in southern India during the sum	
Qn. Find the local wind that blows in southern India during the summa. Loo b. Kalbaisakhi	
Qn. Find the local wind that blows in southern India during the summa. Loo b. Kalbaisakhi	
Qn. Find the local wind that blows in southern India during the summa. Loo b. Kalbaisakhi c. Chinook d. Mangoshower Hint.	
Qn. Find the local wind that blows in southern India during the summa. Loo b. Kalbaisakhi c. Chinook d. Mangoshower Hint.	mer.

Qn No. 22

Chapter Name:Kattinte Uravidom Thedi

Qn.

.Which of the following is a correct statement?

a. The North East Monsoon is the result of high pressure over the Asian Continent and low pressure over the Indian Ocean.

b. The North East Monsoon is the result of a low pressure over the Asian Continent and a high Pressure over the Indian Ocean.

Hint.

a. The Northeast Monsoon is the result of high pressure over the Asian continent and low pressure over the Indian Ocean.

Marks :(2)

Hide Answer

Qn No. 23

Chapter Name:Kattinte Uravidom Thedi

Qn.

State the Ferrel's law.

Hint.

The winds in the Northern Hemisphere deflect towards their right and those in the Southern Hemisphere deflect towards their left due to the Coriolis Effect.

Marks :(1)

Hide Answer

Qn No. 24

Chapter Name: Kattinte Uravidom Thedi

Qn.

Name the zone where the trade winds from both the hemisphere	s converge.		
Hint. Inter Tropical Convergence Zone (ITCZ).	Marks :(1)		
Hide Answer			
Qn No. 25	Chapter Name:Kattinte Uravidom Thedi		
Qn. Which of the following statements is correct? a. The Coriolis force increases towards the Poles from the Equator. b. The Coriolis force decreases towards the Poles from the Equator.			
Hint. a. The Coriolis force increases as towards the Poles from the Eq	uator. <i>Marks :(1)</i>		
Hide Answer			
Qn No. 26	Chapter Name:Kattinte Uravidom Thedi		
On			

Identify the correct statement. a. Due to the vast expanse of oceans, the Westerlies are stronger in the Southern Hemisphere b. Westerlies play a significant role in the climate of North America, Northern European countries and Russia. Hint. a. Due to the vast expanse of oceans, the Westerlies are stronger in the Southern Hemisphere Marks :(1) Hide Answer **Qn No. 27** Chapter Name: Kattinte Uravidom Thedi Qn. 37. The speed of wind will be high in the southern hemisphere than the northern hemisphere. Why? Hint. Due to the vast expanse of oceans in the Southern Hemisphere, the friction is less. Marks :(2) Hide Answer **Qn No. 28** Chapter Name: Kattinte Uravidom Thedi

Qn.

Why does the pressure decreases when the humidity increases?

a. Vapour and air has same density

- b. Vapour is heavier than air
- c. The vapour is lighter than the air

Hint.

c. The vapour is lighter than the air

Marks :(1)

Hide Answer

Qn No. 29

Chapter Name:Kattinte Uravidom Thedi

Qn.

.Match the following

A	В	
Harmattan	India	
Loo	Africa	
Foehn	North America	
Chinook	Europe	

Hint.

A	В
Harmattan	Africa
Loo	India
Foehn	Europe
Chinook	North America

Marks :(4)

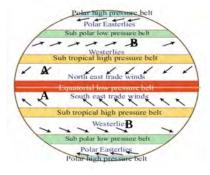
Hide Answer

Qn No. 30

Chapter Name: Kattinte Uravidom Thedi

Qn.

Observe the picture and answer the questions given below.



- a. By what name is the wind blowing in the areas marked 'A' and 'B'?
- b. From what directions are these winds blowing in the northern hemisphere and southern hemisphere?

Hint.

Hints:

- a) 'A'- Trade Winds, 'B'- Westerlies.
- b) Northern hemisphere:- A-North East, B-South West

Southern hemisphere:- A-South East, B- North West

Marks :(4)

Hide Answer

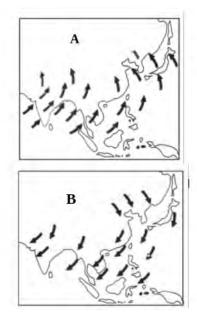
Qn No. 31

Chapter Name: Kattinte Uravidom Thedi

Qn.

Observe the picture and answer the following questions.

- 1. By what name are the winds depicted in figures 'A' and 'B' known?
- 2. How do these are formed?



Hint. Hints:

- 1.' A'-South West Monsoon Wind
- 'B'-North East Monsoon Wind
- 2. The low pressure formed over the land due to the intense day temperature attracts these seawinds and further contributes to the formation of the southwest monsoon winds.

During winter and lowpressure zones over the Indian Ocean, thenortheast trade winds get strengthened.

Marks :(4)

Hide Answer

Qn No. 32

Chapter Name:Kattinte Uravidom Thedi

Qn.

Prepare a description on global winds.

Hint.

*Trade winds-

The winds blow continuously towards the equatorial low pressure belt from sub tropical high pressure belt.

*Westerlies-

Winds blow continuously from sub tropical high pressure belt to sub polar low pressure Hint belt. As the direction of these winds are mostly from the west, these are known as the westerlies.

*Polar Easterlies-

The polar winds are the cold winds that blow from polar high pressure belt to the sub polar low pressure belt. These winds blow from the east in both the hemispheres due to the Coriolis force. Hence these are known as polar easterlies.

Marks :(6)

Hide Answer

Qn No. 33

Chapter Name:Kattinte Uravidom Thedi

Qn.

Prepare a description on the South West Monsoon winds.

Hint.

Hint

- Sunrays fall vertically to the north of the Equator during certain months due to the tilt of the earth's axis.
- As the trade winds cross the equator, they get deflected and transform into South West monsoon winds under the influence of the Coriolis effect.

Marks :(6)

Hide Answer

Qn No. 34

Chapter Name: Kattinte Uravidom Thedi

Qn.

Which is the pressure belt found between the equatorial and sub polar low pressure belts? How does these winds develop?

Subtropical High Pressure Belt (1)

*The hot air ascending from the equatorial low pressure belt cools gradually and subsides Hint at the subtropical zone due to the rotation of the earth.

Marks :(5)

Hide Answer

Qn No. 35

Chapter Name:Kattinte Uravidom Thedi

Qn.

Identify the correct statements.

- a. As the heat increases, the pressure increases.
- b. As the humidity increases, pressure decreases.
- c. As the heat increases ,the pressure decreases
- d. As the altitude increases, Pressure increases.

Hint.

Hint

b, c (1x2 = 2)

Marks :(2)

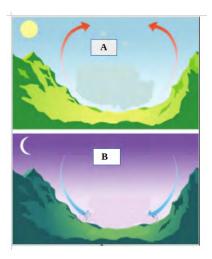
Hide Answer

Qn No. 36

Chapter Name: Kattinte Uravidom Thedi

Qn.

Observe the picture and answer the following questions.



- a. Name the winds shown in diagrams A and B?
- b. Describe the situation in which they form?

Hint.

- a) 'A' Valley Breeze, 'B' Mountain Breeze
- b) The day time the air in the valley gets heated up more than the air on the mountain tops. HintAs a result, the wind blows upslope from the valley. This is known asvalley breeze.

At night the air in the mountainous regions cools due to the intense cold conditions in that region. As cool air is denser, it blows towards the valley. This is known as mountain breeze.

Marks :(4)

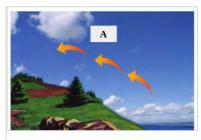
Hide Answer

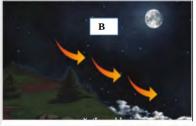
Qn No. 37

Chapter Name: Kattinte Uravidom Thedi

Qn.

Observe the picture and answer the following questions





- a) Name the winds shown as A and B.
- b) Describe the situation in which they form?

Hint.

a: Picture 'A' - Sea breeze, Picture 'B'- Land breeze

b: *The land and sea react differently to Sun's heat. The land gets heated up and air ascends during day time. This leads to the formation of low pressure and causes the comparatively cooler air to blow from the sea. This is known as sea breeze.

*The land cools faster than the sea during the night.

This causes the movement of air from the land to sea. This is the land breeze.

Marks :(4)


Hide Answer

Qn No. 38

Chapter Name: Kattinte Uravidom Thedi

Qn.

Observe pictures and answer the questions given below.



- a) In which of these situations do winds blow smoothly?
- b) What is the reason?

Hint.

a) Picture 'A'- Over ocean surfaces

b) Friction:-The speed of wind will be high over ocean surfaces and plains as the friction is less.

Marks :(3)

Hide Answer

PRINT

Qn No. 1	Chapter Name:Manavavibhavaseshi Vikasanam Indiayil
Qn. 1	
1.Which of t	the following is not a factor in changing the population growth of a country?
(Birth rate,	Death rate, Dependency ratio, Migration)
Hint. 1	
The dependen	ncy ratio
	Marks :(1)
Hide Answer	
Qn No. 2	Chapter Name:Manavavibhavaseshi Vikasanam Indiayil

Qn. 1 2. Which of the following is a quantitative aspect of human resources? (Education, Life expectancy, Health care, Population density) Hint. 1 Population density Marks:(1)

Qn No. 3	Chapter Name:Manavavibhavaseshi Vikasanam Indiayil
Qn. 1 3.Which of the following is a qualitative feature o	of human resources?
(Population density, Population growth, Lite	eracy rate, Dependency ratio)
Hint. 1	
Literacy rate	
	Marks :(1)
Hide Answer	

Qn No. 4	Chapter Name:Manavavibhavaseshi Vikasanam Indiayil
Qn. 1	
Hint. 1	Marks :(1)
Hide Answer	

```
Qn.
1
5 Which of the following belongs to the dependent age group?
(15-59, 18-59, 5-9, 21-30)
```

Hint. 1	
5-9	
	Marks :(1)
Hide Answer	

Qn No. 6 Chapter Name: Manavavibhavaseshi Vikasanam Indiayil Qn. 1 6.Select the goal of the Sarva Shiksha Abhiyan (SSA) from the following. Comprehensive development of children up to six years of age Ensure universal elementary education for all Ensure availability of secondary education Improve the quality of higher education Hint. 1 Ans: Ensure universal primary education. Marks :(1) Hide Answer

Qn No. 7 Chapter Name:Manavavibhavaseshi Vikasanam Indiayil
Qn.
1

7.Write down two situations of declining populations in an area based on factors such as birth rat

Hint.

Population declines as birth rate decreases and death rate increases.

Migration - Population increases in one area and decreases in another.

Marks:(2)

Qn.
1
8.Explain demography and population census

Hint.
1
• The branch of social science that analyses the population, the changes in its size, its stru
• Every country collects information on the number of people in the country, their age, sex, s

Marks:(2)

Hide Answer

Qn No. 9 Chapter Name:Manavavibhavaseshi Vikasanam Indiayil
Qn.
1

9.Which law was passed in 2009 to ensure the goal of 'primary education for all'?

Hint.

1

Right to Education Act 2009

Marks:(1)

Qn No. 10

Chapter Name: Manavavibhavaseshi Vikasanam Indiayil

Qn.

1

10.Classify the following features of the human resource into Qualitative and Quantitative. (Education, life expectency, Death rate, population density, health care, sex ratio)

Hint.

1

Qualitative - Education, Life expectency, Health care Quantitative - Death rate, population density, sex ratio

Marks :(3)

Hide Answer

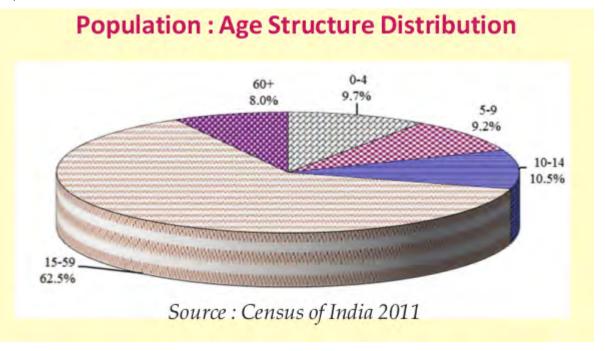
Qn No. 11

Chapter Name: Manavavibhavaseshi Vikasanam Indiayil

Qn.

1

11. Analyse the diagram and answer the questions given below



- a. What percentage of the total population belongs to the age group of 15-59 ?
- b. What percentage of the total population belong to the dependent group?

Hint.

1

Hints:

a. 62.5%

b. 37.4%

Marks :(3)

Hide Answer

Qn No. 12

Chapter Name: Manavavibhavaseshi Vikasanam Indiayil

Qn.

1

12. How does labour force participation rate and dependency ratio affect a country's economy?

Hint.

1

. Increasing the labour force participation rate helps the progress of a nation.

. Increasing dependency ratio leads to a decrease in per capita income.

Marks:(2)

Qn.
1

13.Which institution is aimed at improving the working skills of the youth and ensuring the availa

Hint.
1

National Skill Development and Monetary Reward Scheme

Marks:(1)

Qn.
1
14. Explain the role of education and health care in human resource development.

Hint.
1 Education

. Improves the skills of individuals

. Betters the technological know-how

. Builds skilled people

(any 2)

Health care

- . Creating physical and mental well-being
- . Increases efficiency. (2)

Marks :(4)

Hide Answer

Qn No. 15

Chapter Name: Manavavibhavaseshi Vikasanam Indiayil

Qn.

1

15.'Problems still exist in the education sector of India which need to be solved '- What are they?

Hint.

1

- Certain sections drop out from schools without completing primary education.
- There is a lack of availability of basic facilities in the education sector.
- Quality of education has to be improved.(1x3=3)

Marks :(3)

Hide Answer

Qn No. 16

Qn.

1

16.

List the facilities to be ensured for health care. Also list the various institutions operate to ϵ

Hint.

Health care facilities

- Availability of nutritious food
 - Availability of clean water
 - Preventive measures
 - Cleanliness
 - Medical facilities
 - Ensuring leisure and entertainment
 - Healthy environment

(Any Two)
Institutions:

. Medical Colleges

- . District hospitals
- . Community Health Centers
- . Primary Health Centers
- . Health centers

(Any two)

(1x2=2)

Marks :(4)

Hide Answer

Qn No. 17

Chapter Name:Manavavibhavaseshi Vikasanam Indiayil

Qn.

1

17. Explain how healthy persons can participate in the progress of a country.

Hint.

1

Hint

- Production increases with the increase in efficiency and the number of working days.
- Natural resources can be utilised properly.
- Medical expense can be reduced, thereby reducing the government's expenditure.

Marks :(4)

Hide Answer

Qn No. 18

Chapter Name: Manavavibhavaseshi Vikasanam Indiayil

Qn.

1

18.Match column B with A

Α	В
Integrated Child Development Scheme (ICDS)	Secondary Education
Sarva Shiksha Abhiyan (SSA)	Improving the working skills of the youth and ensuring the availability of people with employable skills
Rashtriya Madhyamik Shiksha Abhiyan (RMSA)	Health Care for Pregnant and Breastfeeding Mothers
Rashtriya Uchthal Shiksha Abhiyan (RUSA)	universal primary education
National Skill Development and Monetary Rewards Scheme	Sarva Shiksha Abhiyan (SSA)

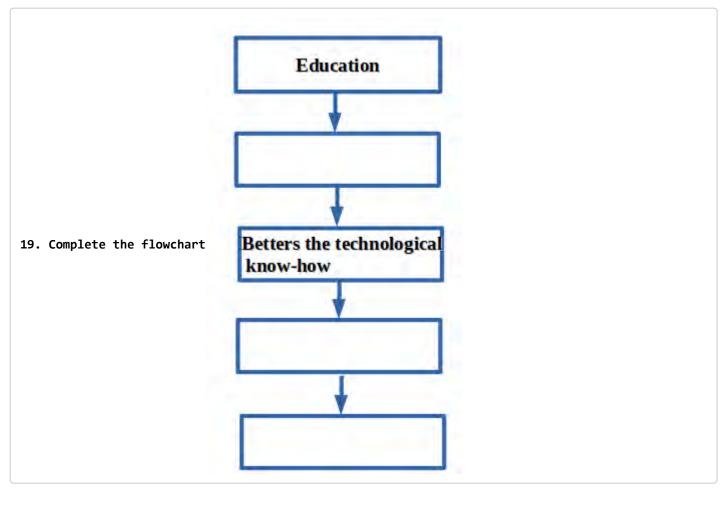
Hint.	
Ans:	
•	Health care for pregnant and lactating mothers
•	Universal primary education
•	Secondary Education
•	Higher Education
•	Ensuring the availability of people with employable skills
	Marks :(4)
Hide A	nswer

Qn	No.	19
ЩII	NO.	13

Chapter Name: Manavavibhavaseshi Vikasanam Indiayil

Qn.

1



Hint.

1

- · Improves the skills of individuals
- · Helps to secure better job and income
- Improves the standard of living

Marks :(3)

Hide Answer

Qn No. 20

Chapter Name: Manavavibhavaseshi Vikasanam Indiayil

Qn.

1

20. Complete the word web related to the importance of human resource development. Productivity of the workers increases **Improved** human resource Makes possible the development and use of advanced technology Hint. 1 a.Improves the skills of individuals b.Helps to secure better job and income. c.Improves the standard of living Marks :(4) Hide Answer

Qn No. 21

Chapter Name: Manavavibhavaseshi Vikasanam Indiayil

Qn.

1

Explain how decreasing labour force participation rate and increasing dependency ratio affect a co

Hint.

Hint

The decline in labour force participation rate leads to lower production and lower income. An increase in the dependency ratio decreases the per capita income.

1

Marks :(2)

Hide Answer

Qn No. 22

Chapter Name: Manavavibhavaseshi Vikasanam Indiayil

Qn.

1

The age group between 15 and 59 has the capability to contribute to the progress of the nation - §

Hint.

1

The age group 15 - 59, who are either employed or actively looking for jobs.

This age group has the capability to contribute to the progress of the nation.

Marks :(2)

Hide Answer

Qn No. 23

Chapter Name: Manavavibhavaseshi Vikasanam Indiayil

Qn.

1

Explain how the birth rate, Death rate and migration of a land area affect its population.

Hint.

Hint

Birth rate increases, death rate decreases - populations increases.

The birth rate decreases, the death rate increases - the population declines

Birth rate and death rate are equal - no change in population.

1

Marks :(4)

Hide Answer

Qn No. 24

Chapter Name: Manavavibhavaseshi Vikasanam Indiayil

Qn.

1

Prepare a note on the need for population study.

Hint.

1

- . to quantitatively assess the different needs of the people
- . to plan activities and programmes
- . Informs the availability of human resource in a country
- . Depicts the extent of basic facilities required by the people.
- . Determines the socio economic development policies.
- . Quantfies the goods and services required

(1x 4 = 4 of any four)

Marks :(4)

Hide Answer

Qn No. 25	Chapter Name:Manavavibhavaseshi Vikasanam Indiayil
Qn. 1	
Which agency is leading the census operation	s in India?
Hint.	
Office of the Population Registrar General a	nd Census Commissioner
	Marks :(1)
Hide Answer	

Qn No. 26	Chapter Name:Manavavibhavaseshi Vikasanam Indiayil
Qn.	
1	
26.Write any two features each of qualitative an	nd quantitative aspects of the human resource
Hint.	
1	

Hint

Qualitative

- . Education
- . Health care.
- . Training
- . Social capital

Quantitative

- . Size of population
- . growth Population
- . Population density
- . Population structure

Marks :(4)

Hide Answer

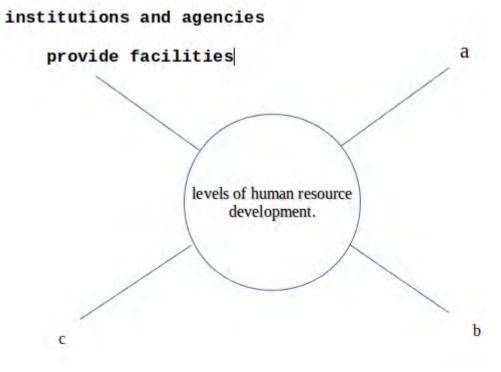
Qn No. 27

Chapter Name: Manavavibhavaseshi Vikasanam Indiayil

Qn.

1

27. Complete the Word web.



Hint.

1

- a. Individuals take efforts
- b. Family creates an environment
- c. Nation provides the necessary facilities

Marks :(3)

Hide Answer

PRINT

Qn No. 1

Chapter Name: Bhoothalavishakalanom Bhoopadangaliloode

Qn.

Identify the map symbols and match the columns.

A		В	
ооосе	1	State boundary	
	2	Railway(Broad gauge)	
	3	District boundary	
	- 4	Tubewell	
	A	3	

Hint.

Hints:

a-2, b-1, c-4, d-3

Marks :(1)

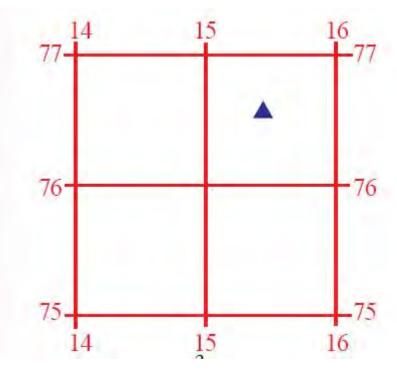
Hide Answer

Qn No. 2

Chapter Name: Bhoothalavishakalanom Bhoopadangaliloode

Qn.

1.Find out the location of tube well in the given grid, using the 4-figure grid reference method.



Hint.

Hint:

• Tube well- 1576

Marks :(1)

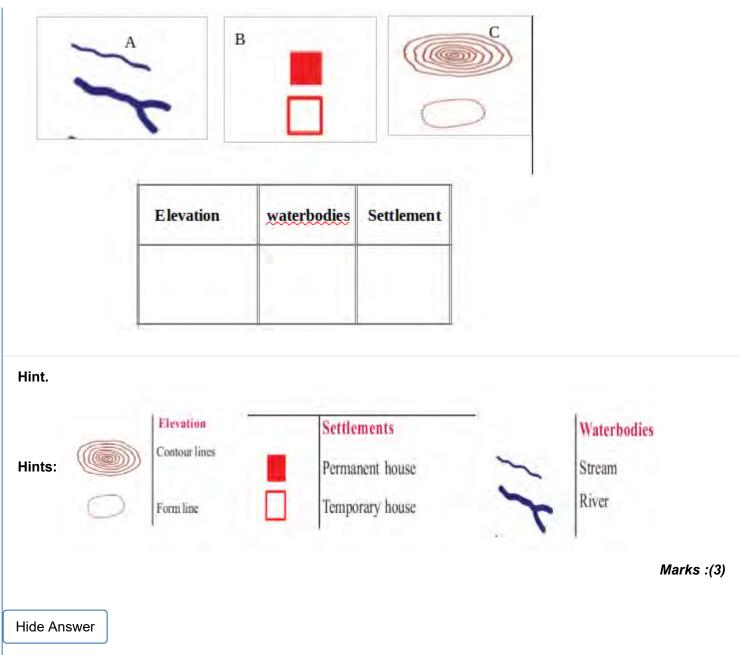
Hide Answer

Qn No. 3

Chapter Name: Bhoothalavishakalanom Bhoopadangaliloode

Qn.

2. Identify the following geographical features and catagorize them as elevation,waterbodies, and settlements.

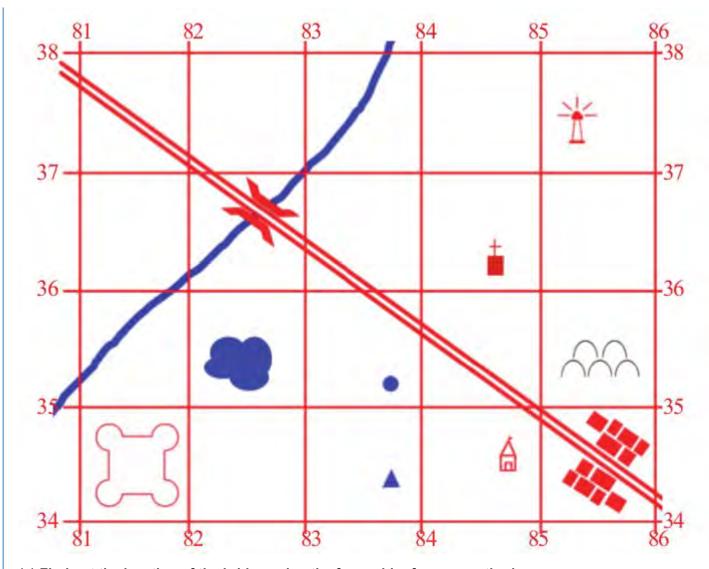


Qn No. 4

Chapter Name: Bhoothalavishakalanom Bhoopadangaliloode

Qn.

Observe the following grid and answer the questions below.



- (a) Find out the location of the bridge using the four-grid reference method.
- (b) In which direction of the area is the light house located?
- (c) In which direction of the area is the graveyard?

Hint.

Hint

(a) 8236 (b) North east (c) east

Marks :(3)

Hide Answer

//20/22, 5:11 PM	QBMS
Qn No. 5	Chapter Name:Bhoothalavishakalanom Bhoopadangaliloode
Qn. 5. What is the size of the grids in grid?	n the topographical maps? What is the actual area represented by each
Hint. Hint	
2cm length, 2cm width	
1 km length x 1 km Width=1km ²	!
-	Marks :(2)
Hide Answer	
Qn No. 6	Chapter Name:Bhoothalavishakalanom Bhoopadangaliloode
Qn. 7.What does the topographic nu	umber indicate?
Hint.	

Hint: The area it represents Marks :(1) Hide Answer

Qn No. 7 Chapter Name:Bhoothalavishakalanom Bhoopadangaliloode Qn. How can we read the six digit grid reference 155766 '. Hint.

Hint

(155766 - fifteen five seventy six six)

Marks :(1)

Hide Answer

Qn No. 8

Chapter Name: Bhoothalavishakalanom Bhoopadangaliloode

Qn.

9. What are the basic concepts that are essential for reading topographical maps?

Hint.

Hint:

A thorough knowledge of the numbering scheme, locational aspects, the conventional signs and symbols, the elevation and slope of the terrain, and the methods of their representation are very essential for comprehending topographic maps.

Marks :(2)

Hide Answer

Qn No. 9

Chapter Name: Bhoothalavishakalanom Bhoopadangaliloode

Qn.

10. Mention any four marginal information in the topographic maps.

Hint.

Hint:

The toposheet number, name of the area, latitudes and longitudes, values of northings and eastings, scale of the map,contour interval, year of survey and publication and the agency in charge of the survey are the marginal information in the topographic maps.

Marks :(2)

Hide Answer

Qn No. 10

Chapter Name: Bhoothalavishakalanom Bhoopadangaliloode

Qn.

11. What is the latitudinal and longitudinal extent of the degree sheets?

Hint.

Hint

1 degree latitude - longitude extent

Marks :(1)

Hide Answer

Qn No. 11

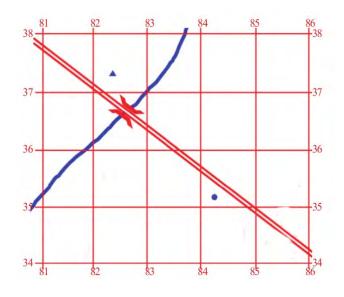
Chapter Name: Bhoothalavishakalanom Bhoopadangaliloode

Qn.

12. Some geographical features and their four-grid references are given. Draw model grids and locate them suitably

- (a) Well 8435
- (b) Tube well 8237

Hint. Hints:



Marks :(2)

Hide Answer

Qn No. 12	Chapter Name:Bhoothalavishakalanom Bhoopadangaliloode
Qn. 13. Mention any two situat	ions where intervisibility assessment in toposheets can be applied.
Hint. Hint: Intervisibility assessment transmission towers.	is being applied for erecting electric posts,mobile towers and wireless Marks:(2)
Hide Answer	
Qn No. 13	Chapter Name:Bhoothalavishakalanom Bhoopadangaliloode
physical features, and cul Rivers, Springs, Latitude,	on are found on a topographic map. Classify them as marginal information, ural features Longitude, Lakes, Places of worship, agricultural lands, bridges, Contour
interval Marginal information	Physical features Cultural features
Hint. Hint :	

Cultural features

Physical features

Marginal information

Places of worship Latitude **Rivers** bridges Longitude **Springs Agricultural lands Contour interval** Lakes Marks :(5) Hide Answer Chapter Name:Bhoothalavishakalanom Bhoopadangaliloode Qn No. 14 15. What is the latitudinal and longitudinal extent of million sheets of topographic maps? Hint. Hints: 4⁰ latitude and 4⁰ longitude Marks :(1) Hide Answer

Qn No. 15	Chapter Name:Bhoothalavishakalanom Bhoopadangaliloode	
Qn. 16.How many million sheets are prepared fo	or depicting the whole world?	
Hint. Hint:		
2222 Sheets	Marks :(1)	

Hide Answer

Qn No. 16

Chapter Name: Bhoothalavishakalanom Bhoopadangaliloode

Qn.

17. Write any two uses of topographic maps.

Hint.

Hint:

- Analysis of the physical and the cultural features of the earth surface.
- For military operations and the preparation of military maps.
- Identification and studying of the natural and the cultural resources of a region as part of economic planning.
- For urban planning.

Marks :(2)

Hide Answer

Qn No. 17

Chapter Name: Bhoothalavishakalanom Bhoopadangaliloode

Qn.

18. Mention any two geographical features represented in topographical maps with brown color?

Hint.

Hint

- Contour lines
- Sand dunes
- Sand hills
- Form lines

Marks :(2)

Hide Answer

Qn No. 18	Chapter Name:Bhoothalavishakalanom Bhoopadangaliloode	
Qn. 19.Which is the official agency preparing to	pographic maps in India?	
Hint: The Survey of India Hide Answer	Marks :(1)	

Qn.
21. Identify the figures that represent the Eastings in the given grid reference.
826347

Hint. Hint:

Qn No. 19

826

Marks :(1)

Hide Answer

Qn No. 20

Chapter Name: Bhoothalavishakalanom Bhoopadangaliloode

Chapter Name: Bhoothalavishakalanom Bhoopadangaliloode

Qn.

22. What are reference grids?

Hint.

Hint:

A joint network of Eastings and Northings.

Marks :(1)

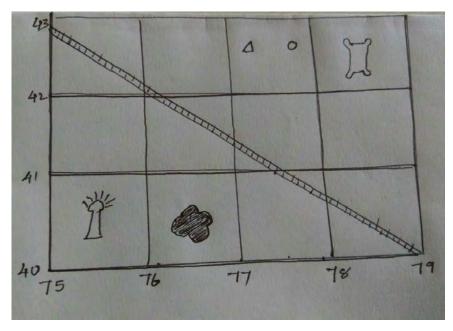
Hide Answer

Qn No. 21

Chapter Name: Bhoothalavishakalanom Bhoopadangaliloode

Qn.

23. Analyse the given model grid and answer the following questions.



- (a) In which direction of the fort does the railway line pass through?
- (b) What are the geographical features north of the railwayline?
- (c) Find the four-figure grid reference of the lighthouse.

Hint.

Hint:

- (a) West
- (b) Tube well, well and fort
- (c) 7540

Marks:(4)

Hide Answer

Qn No. 22

Chapter Name: Bhoothalavishakalanom Bhoopadangaliloode

Qn.

24. Mention any two features of Eastings and Northings in the topographical maps.

Hint.

Hint:

Eastings

- These are north-south lines
- Their value increases towards the East

Northings

- These are lines drawn in the east-west direction.
- Their value increases towards the north.

Marks :(4)

Hide Answer

Qn No. 23

Chapter Name: Bhoothalavishakalanom Bhoopadangaliloode

Qn.

25. Write any two features that can be found in Contour lines.

Hint.

Hints:

- Altitude of the place
- · Nature of the slope
- Shape of the landform

(Any two)

Hide Answer

Qn	No.	24
Q I I	110.	

Chapter Name: Bhoothalavishakalanom Bhoopadangaliloode

Qn.

26. If majority of places in a topographic map is represented in white color, what kind of a place is this?

Hint.

Hint:

Barren land

Marks :(1)


Hide Answer

Qn No. 25

Chapter Name: Bhoothalavishakalanom Bhoopadangaliloode

Qn.


27. What is represented by the following symbols in topographic maps.



В



Hint.



Marks :(2)

Hide Answer

Qn No. 26

Chapter Name: Bhoothalavishakalanom Bhoopadangaliloode

Qn.

35 F / 3 is the number of a topographic map. What denote 35, F and 3 represents?

Hint.

Hints:

- 35 Million Sheet number
- F degree sheet number
- 3 actual toposheet number

Marks :(3)

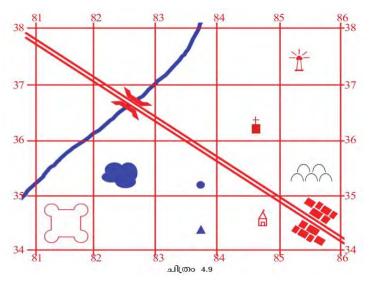
Hide Answer

Qn No. 27

Chapter Name: Bhoothalavishakalanom Bhoopadangaliloode

Qn.

Locate the light house using four figure grid reference method.



Hint.

Hints:

Four-figure reference - 8537

Marks :(1)

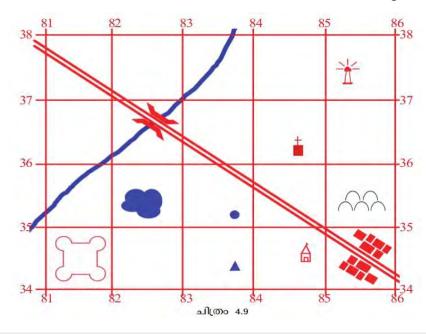
Hide Answer

Qn No. 28

Chapter Name: Bhoothalavishakalanom Bhoopadangaliloode

Qn.

Find the location of the wells and tube wells in the model grid using the four-figure grid reference.



Hint.

Phints:
Well- 8335, , Tube well- 8334

Marks:(2)

Hide Answer

Chapter Name:Bhoothalavishakalanom Bhoopadangaliloode

Qn.
Mention the colours used to represent the following geographical features in topographic maps?

(a) Metalled Road (c) Permanent settlement

(b) Barren land (d) Tube well

Hint. Hint

(a) red (c) red

(b) white (d) blue

Marks :(2)

Hide Answer

Qn No. 30

Chapter Name: Bhoothalavishakalanom Bhoopadangaliloode

Qn.

Degree sheets are divided into 16 parts. How much is the latitudinal extent of each part?

Hint.

Hint:

15 minute

Marks :(1)

Hide Answer

Qn No. 31

Chapter Name: Bhoothalavishakalanom Bhoopadangaliloode

Qn.

Classify the following geographical features on the basis of colour .

(Forests, Non perennial water bodies, trees, boundary lines, grass lands, and railway lines)

Green colour- Black colour

Hint.

Green	Black
Forests	Non perennial water bodies
Meadows	Railway
Trees	Boundary lines

Marks :(3)

Hide Answer

Qn No. 32

Chapter Name: Bhoothalavishakalanom Bhoopadangaliloode

Qn.

Arrange B and C columns to match with column A.

A	В	C
Road	a TOTAL	1
Railway	ь	2
Boundaries	c =====	3

Hint.

Hints:

Road c2, Railway a3, Boundaries b1

Marks :(3)

Hide Answer

PRINT

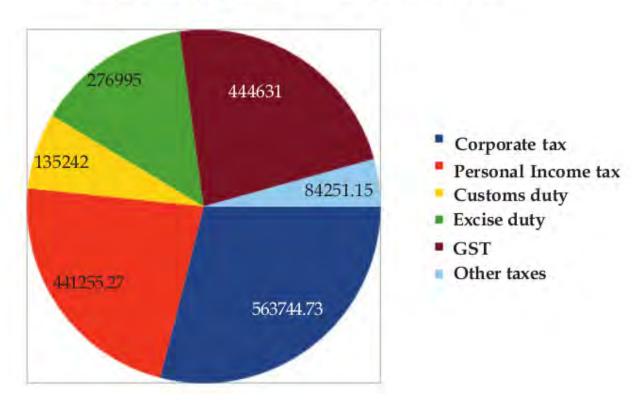
Qn No. 1

Chapter Name: Pothuchalanavum Pothuvarumanavum

Qn.

Analyse the diagram and answer the following questions.

Central budget 2017 - 18 Tax revenue



- 1. From which tax does the government get the most revenue?
- 2. How much income does the government receive from income tax?
- 3. What is the total revenue from GST, customs duty and excise duty?

Hint.

Hint

- 1. Corporate Tax (Rs. 563744.73 crores)
- 2. 441255.27 crores
- 3. 856868 crores

Marks :(3)

Hide Answer

Qn No. 2

Chapter Name:Pothuchalanavum Pothuvarumanavum

Qn.

2. Write 2 examples each for direct tax and indirect taxes.

Hint.

Hint

Direct tax - corporate tax, personal income tax, employment tax, land tax

(1x2 = 2)

Indirect Taxes - SGST and CGST (1x2 = 2)

Marks :(4)

Hide Answer

Qn No. 3

Chapter Name: Pothuchalanavum Pothuvarumanavum

Qn.

3. Categorise the following taxes as Central Taxes, State Taxes and Local Self Government Taxes.

(Employment Tax, Land Tax, Corporate Tax, Personal Income Tax, SGST, Entertainment Tax)

Hint.

Hints

Central government Taxes include:

- 1. Corporate tax
- 2. Personal Income Tax,

State government Taxes:

1. SGST

2. Land tax	
Local Self Government Taxes:	
1. Labour tax	
2. Entertainment tax	
	Marks :(3)
Hide Answer	
Qn No. 4	Chapter Name:Pothuchalanavum Pothuvarumanavum
Qn. 4. Fill the following question suitably	
Direct taxes (a)	
Corporate Tax (b) (Score 2)	
Hint.	
Hints	
a. Indirect taxes.	
b. GST	
	Marks :(2)
Hide Answer	
Qn No. 5	Chapter Name:Pothuchalanavum Pothuvarumanavum

АВ

Match column B with Column A

2/20/22, 5:14 PM

QBMS Tax imposed on the income of Cess individuals. Additional tax for meeting some special purpose **Personal Income Tax Indirect taxes imposed** Surcharge by central and state governments. **GST** Additional tax on tax amount Hint. Hints: В Α Cess Additional tax for meeting some special purpose Tax imposed on the income of **Personal Income Tax** individuals. Surcharge Additional tax on tax amount **Indirect taxes imposed GST** by central and state governments. Marks :(4) Hide Answer

Qn No. 6	Chapter Name:Pothuchalanavum Pothuvarumanavum
Qn.	

6. Observe the table and answer the following questions.

Year	Internal debt (Rupees in crores)	External debt (Rupees in crores)	Total debt (Rupees in crores)
2012 - 13	3764456	177288	3941744
2013 - 14	4240766	184580	4424346
2014 - 15	4775900	194286	4970186
2015 - 16	5298216	205459	5503675
2016 - 17	5741710	408108	6149818
2017 - 18 ^{BE}	6180027	423897	6603924

Status paper on government debt (Feb. 2018)

- 1. How much has the public debt increased in 2017-18 compared to 2013-14?
- 2. How much has the domestic debt increased in 2017-18 compared to 2012-13?
- 3. Which year the country recorded lowest growth in external debt?

Hint.

Hints

- 1. 2179578 crores
- 2. 2415571 crore
- 3. Financial year 2012-2013

Marks :(3)

Hide Answer

Qn No. 7

Chapter Name: Pothuchalanavum Pothuvarumanavum

Qn.

7. Write down three basic information you can find in a GST bill.

Hint	
GST Registration Number	
Various tax rates	
Items that are not GST imposed	
Information about the institution.	
	Marks :(3)
Hide Answer	
Qn No. 8	Chapter Name:Pothuchalanavum Pothuvarumanavum
Qn. 8. How do the Center and States share the CGST,	SGST and IGST tax allocations?
Hint.	
Hint	
Hint CGST and SGST taxes are extracted from consum	
Hint	
Hint CGST and SGST taxes are extracted from consum	
Hint CGST and SGST taxes are extracted from consum	Government.
Hint CGST and SGST taxes are extracted from consum The State's share in IGST is given by the Central C	Government.
Hint CGST and SGST taxes are extracted from consum The State's share in IGST is given by the Central C	Government.

9. Write any two of the important tasks of the GST Council.

Taxes, cess and surcharges that are to be merged into GST.

Hint. Hint:

The goods and services that are to	be brought under GST.
Determining GST rates.	oluded items into CST
The time frame for including the ex Determining the tax exemption limit	
Determining the tax exemption limit	ton the basis of total turnover.
	Marks :(2)
	marno 1(2)
Hide Answer	
Qn No. 10	Chapter Name:Pothuchalanavum Pothuvarumanavum
Qn. 10. According to the current structu	ure, who is the Chairman of the GST Committee?
Hint. Hint	
Union Finance Minister	
	Marks :(1)
Hide Answer	
Qn No. 11	Chapter Name:Pothuchalanavum Pothuvarumanavum
Qn. 11. List out current GST rates in Inc	lia?
Hint. Hint	
5%, 12%, 18% and 28%	
https://samagra.kite.kerala.gov.in/#/question-bank/pag	ge 7/2

Marks :(2)

Hide Answer

Qn No. 12

Chapter Name: Pothuchalanavum Pothuvarumanavum

Qn.

12. Which tax is imposed on inter-state transactions?

Hint.

Hint

Integrated GST (IGST)

Marks :(1)

Hide Answer

Qn No. 13

Chapter Name: Pothuchalanavum Pothuvarumanavum

Qn.

13. The table lists the hypothetical budget data for some years of a country. Observe the list and answer the following questions.

Year	Income(In cores)	Expenditure (In crores)
2013-14	9467	8376
2014-15	9965	9965
2015-16	10346	12264

(Hints - deficit budget, surplus budget, balanced budget)

- 1. Which year has the highest expenditure recorded?
- 2. The year in which the lowest income was recorded?
- 3. Classify the budget for 2013-14, 2014-15 and 2015-16 according to indicators.

Hint.

Hints:

- 1. $2015-16 (1 \times 1 = 1)$
- 2. $2013-14 (1 \times 1 = 1)$
- 3. 2013-14 Surplus Budget

2014-15 - Balanced Budget

2015-16 - Deficit budget $(1 \times 3 = 3)$

Marks :(5)

Hide Answer

Qn No. 14

Chapter Name:Pothuchalanavum Pothuvarumanavum

Qn.

14. Write any three reasons for the increase of public debt in India.

Hint.

Increased defence expenditure

Increase in population

Social welfare activities

Developmental activities

Marks :(3)

Hide Answer

Qn No. 15

Chapter Name: Pothuchalanavum Pothuvarumanavum

Qn.

15. Some direct taxes are given below. Classify them into taxes imposed by Central government, State government and Local self government.

(Corporate tax, Land tax, Professional tax, Stamp duty, Property tax, Personal income tax.)

Hint.

Hint

Central Government - Corporate Tax and Personal Income Tax

State Government - Land Tax and Stamp Duty

Local Self Government – Professional Tax and Property Tax

Marks :(3)

Hide Answer

Qn No. 16

Chapter Name: Pothuchalanavum Pothuvarumanavum

Qn.

16. Which among the following is the financial year in India.

(January 1st to December 31st,

June 1st to May 31st;

March 1st to February 28th

April 1st to March 31st)

Hint.

Hint

April 1st to March 31st

Marks :(1)

Hide Answer

Qn No. 17

Chapter Name: Pothuchalanavum Pothuvarumanavum

Qn.

18. Name the financial statement showing the expected income

and expenditure of the government.

Hint.
Hint.
Budget

Marks:(1)

Qn No. 18

Chapter Name: Pothuchalanavum Pothuvarumanavum

Qn.

19. What is Fiscal Policy? Write two goals of the Fiscal policy.

Hint.

Hint:

Government's policy regarding public revenue, publicexpenditure and public debt is called fiscal policy.

Goals

- · Attain economic stability
- Create employment opportunities
- Control unnecessary expenditure (Any Two)

Marks :(3)

Hide Answer

Qn No. 19

Chapter Name: Pothuchalanavum Pothuvarumanavum

Qn.

20. Correct the false statements given below.

Deficit Budget - Income = Expenditure

Surplus budget - income <expenditure

Balanced Budget - Income> Expenditure

2/20/22, 5:14 PM **QBMS** Hint. Hints: **Deficit Budget - Income < Expenditure** Surplus Budget - Income> Expenditure **Balanced Budget - Income = Expenditure** Marks :(3) Hide Answer

Qn No. 20

Chapter Name: Pothuchalanavum Pothuvarumanavum

Qn.

21. Explain public finance and Fiscal policy.

Hint.

Hint

Public Finance

- * The branch of economics that relates to public income, public expenditure and public debt
- * Represented through Budget.

Fiscal Policy

- * Government policy regarding public revenue, public expenditure and public debt.
- * Fiscal policy helps in nourishing the developmental activities and to attain growth

Marks :(4)

Hide Answer

Qn No. 21

Chapter Name: Pothuchalanavum Pothuvarumanavum

22. How does an increase in population increases the government expenditure?

	Hint. Hint:	
	As population increases, facilities for education, he The government has to spend more money for suc	ealth, shelter, etc. have to be provided for more people. h facilities.
		Marks :(2)
	Hide Answer	
L		
	Qn No. 22	Chapter Name:Pothuchalanavum Pothuvarumanavum
	Qn. 23. what are the features of surplus budget and def	ficit budget.
	Hint. Hint	
	Surplus Budget:- income is more than expenditure	•
	Deficit Budget:- expenditure is more than income.	
		Marks :(2)
	Hide Answer	
	Qn No. 23	Chapter Name:Pothuchalanavum Pothuvarumanavum
	Qn. 24. Compare developmental expenditure and non-o	developmental expenditure.
	Hint. Hint Developmental Expanditure:	
	Developmental Expenditure:	

The expenditure incurred by the government for constructing roads,

bridges and harbours, starting up new enterprises, setting up educational institutions Non-developmental expenditure Expenditure incurred for war, interest, pension, etc. Marks :(2) Hide Answer **Qn No. 24** Chapter Name: Pothuchalanavum Pothuvarumanavum Qn. 25. How can we control inflation and deflation through Fiscal Policy? Hint. Hint: 1. Increasing taxes during inflation reduces people's purchasing power. Price decreases with the decrease in purchase 2. Reducing taxes during deflation, increase the purchasing power of people. Price increases with the increase of purchase. Marks :(4) Hide Answer **Qn No. 25** Chapter Name: Pothuchalanavum Pothuvarumanavum Qn.

Hint.

Hint

Attain economic stability

26. Write any two goals of fiscal policy.

- Create employment opportunities
- Control unnecessary expenditure

Marks :(2)

Hide Answer

Qn No. 26

Chapter Name: Pothuchalanavum Pothuvarumanavum

Qn.

27. Match the items in colomn B with the appropriate items in column 'A'

Α

В

The financial statement showing expected income and expenditure during a financial year

Surplus Budget

experioriture during a illiancial year

Budget

Income >Expenditure

Income=Expenditure

Deficit Budget

Income<Expenditure

Balanced

Budget

Hint.

Hints:

1. Budget 2. Balanced Buget 3. Surplus Buget 4. Deficit Buget

Marks :(4)

Hide Answer

Qn No. 27

Chapter Name: Pothuchalanavum Pothuvarumanavum

28. What is public finance?

Hint.

Hint:

The branch of economics that relates to public income, public expenditure and public debt.

Marks :(2)

Hide Answer

Qn No. 28

Chapter Name:Pothuchalanavum Pothuvarumanavum

Qn.

29. Observe the table and answer the following questions.

Year	Internal debt (Rupees in crores)	External debt (Rupees in crores)	Total debt (Rupees in crores)
2012 - 13	3764456	177288	3941744
2013 - 14	4240766	184580	4424346
2014 - 15	4775900	194286	4970186
2015 - 16	5298216	205459	5503675
2016 - 17	5741710	408108	6149818
2017 - 18 ^{BE}	6180027	423897	6603924

Status paper on government debt (Feb. 2018)

- 1) How much did public debt increase in 2017-18 compared to 2012-13
- 2) How much did internal debt increase in 2017-18 compared to 2012-13?
- 3) Which is the year that records least increase in foreign debt?

Hint.

Hints:

1. 2662180 crores 2. 2415571 3. 2013-14

Marks :(3)

Hide Answer

Qn No. 29

Chapter Name: Pothuchalanavum Pothuvarumanavum

Qn.

30. Some non-tax revenue sources are listed below. Elucidate.

Grant, Interest, Profit, Fine

Hint.

Hint

Grant: Financial aid is given by one government to another government.

Interest: Government receive interest for loans given tovarious enterprises, agencies and countries.

Profit: Income from government enterprises.

Fine: Punishment for violating the laws.

Marks :(4)

Hide Answer

Qn No. 30

Chapter Name: Pothuchalanavum Pothuvarumanavum

Qn.

31. What is the difference between taxes and fees?

Hint.

Hint:

Taxes - Tax is acompulsory payment to the government made by the public for meeting public expenditure.

Fees - Fees is the reward collected for the government's services

Marks :(2)

Hide Answer

Qn No. 31

Chapter Name: Pothuchalanavum Pothuvarumanavum

Qn.

32. What is the difference between surcharge and cess?

Hint.

Hint

Surcharge - Surcharge is an additional tax on tax amount

Cess - Cess is an additional tax for meeting some special purpose of

government.

Marks :(2)

Hide Answer

Qn No. 32

Chapter Name: Pothuchalanavum Pothuvarumanavum

Qn.

33. Classify the features of direct tax and indirect tax.

Hint.

Direct tax

- 1. tax is paid by the person on whom it is imposed.
- 2. the burden of the tax is borne by the same person on whom tax isimposed.

Indirect taxes

1. The tax burden can be shifted from the person on whom it is imposed to another person.

Marks :(4)

Hide Answer

Qn No. 33	Chapter Name:Pothuchalanavum Pothuvarumanavum
_	
Qn.	
34. What are the two main sources of public revenu	ie?
·	
Hint.	
Hint:	
1. Tax Revenue	
1. Tax Revenue	
2. Non-tax revenue	
Z. Non-tax revenue	
	Marks :(2)
Hide Answer	

Qn No. 34

Chapter Name: Pothuchalanavum Pothuvarumanavum

Qn.

35. What is public expenditure? Mention any three reasons for increasing public expenditure in India?

Hint.

Hint:

Public Expenditure - Government Expenditure

Causes -

- Increase in the defense expenditure
- Welfare activities
- Urbanization

Marks :(4)

Hide Answer

Qn No. 35	Chapter Name:Pothuchalanavum Pothuvarumanavum
Qn. 36. Write two examples for developmental and no	on-developmental expenditure.
Hint. Hint:	
Developmental expenditure - Port, bridge, road, n	new enterprises and educational institutions
Non-developmental expenditure - war, interest, po	ensions
	Marks :(4)
Hide Answer	
Qn No. 36	Chapter Name:Pothuchalanavum Pothuvarumanavum
Qn. Write the features of Internal and External debt.	
Hint. Hint	

Internal Debt - the loans availed by the government from individuals and institutions within the country.

External Debt - the loans availed from foreign governments and international institutions.

Marks :(2)

Hide Answer

PRINT

Qn No. 1

Chapter Name: Akashakannukalum Arivinte Vishakalanavum

Qn.

1,Which analytical technique in Geographic Information System can be used to understand the change in crop in your area? What are the features of this analytical possibility?

Hint.

Overlay analysis is used to identify the interrelationship of various surface features on earth and the changes they have undergone over a period of time.

Marks :(3)

Hide Answer

Qn No. 2

Chapter Name: Akashakannukalum Arivinte Vishakalanavum

- 2,Network analysis, buffer analysis and overlay analysis are the important analytical capabilities of GIS.Examine the statement and answer the following questions.
- A. Which analytical capabilities in the Geographic Information System would you use to find the easiest route from school to any tourist centre?
- B. The land needs to be acquired for the airport development project. Which analytical capability would you apply?
- C. Write down any two analytical capabilities in the GIS

Hint.

Network Analysis (1)	
Overlay analysis (1) (1 x 2 = 2 to explain any	two analytical capabilities)
	Marks :(4)
Hide Appurer	
Hide Answer	
Qn No. 3	Chapter Name:Akashakannukalum Arivinte Vishakalanavum
Qn.	
3,If you intend to set up a horn banning boar	rd within half a kilometer of your school. Which analytical
possibility in GIS system can be used here?	What are the other analytical possibilities of GIS?
Hint.	
Buffer Analysis	
Network analysis, buffer analysis and overla	ny analysis((1 x 2 = 2 to describe any two)
	Marks :(4)
	War No. (4)
Hide Appurer	
Hide Answer	
Qn No. 4	Chapter Name:Akashakannukalum Arivinte Vishakalanavum
Qn.	
4. 'Remote sensing technology is very usefu	ıl for man'.Substantiate

Hint.

For weather observations

For ocean explorations

For understanding land use

For the monitoring of flood and drought

For identifying forest fires in deep forests and to adopt

controlling measures

To collect data regarding the extent of crops and spread of

pest attack

For oil explorations

To locate places with ground water potential

Marks :(6)

Hide Answer

Qn No. 5

Chapter Name: Akashakannukalum Arivinte Vishakalanavum

Qn.

5, What are the advantages of the Geographic Information System in our daily life?

Hint.

It can exhibit, renew, and produce new maps in addition to the analysis and preparation of maps and graphs based on data aquired.

Marks :(6)

Hide Answer

Qn No. 6

Qn.

6, What are the characteristics of Sunsynchronous satellites orbiting the poles? Hint. The orbit of these satellites is about 1000 kilometres below the earth's surface. • The field of view is less than that of the geostationary satellites. · Repetitive data collection is possible. Used data for collection on natural resources, land use, ground water, etc. • These satellites are mainly used for remote sensing purposes. · Eg..IRS series are remote sensing satellites. Marks :(5) Hide Answer Qn No. 7 Chapter Name: Akashakannukalum Arivinte Vishakalanavum Qn. 7, What are the characteristics of Geostationery satellites that orbit the earth? Hint. The orbit the earth at an elevation of about 36000 kilometres above the earth. https://samagra.kite.kerala.gov.in/#/question-bank/page 4/21

Chapter Name: Akashakannukalum Arivinte Vishakalanavum

· One third of the earth comes under its field of view.

 As the movement of these satellites corresponds to the speed of rotation of the earth, it stay constantly above a specific place on the earth.

- This helps in continuous data collection of an area.
- · It is used in telecommunication and for weather studies.
- · eg.The INSAT series are geostationary satellites

Marks :(5)

Hide Answer

Qn No. 8

Chapter Name: Akashakannukalum Arivinte Vishakalanavum

Qn.

- 8, Suggest the analytical capabilities can be used in the situations given below
- a. To find homes within 3 km of a school.
- b. To find the lowest travel distance.

а

Hint.

- a. Buffer Analysis
- b. Network Analysis

Marks :(4)

Hide Answer

Qn No. 9

Chapter Name: Akashakannukalum Arivinte Vishakalanavum

9,Given are the characteristics of geostationa accordinhly.	ary and Sun synchronous satellites. Classify them
uooorummy.	
iRepetitive data collection is possible.	
ii. This helps in continuous data collection of	an area.
iii. These satellites are mainly used for remot	e sensing.
iv. It is used in telecommunication and for we	eather studies.
Hint.	
Sun synchronous satellites	
Geostationary satellites, Sun synchronous satellites	
Geostationary satellites	
Goodanonal y catolineos	
	Marks :(4)
Hide Answer	
Qn No. 10	Chapter Name:Akashakannukalum Arivinte Vishakalanavum
Qn.	
10,'Though aerial photographs have several r	merits, they have some limitations as well'. Explain.

Hint.

- · The shaking of aircrafts may affect the quality of photos.
- · The aircraft requires open space for takeoff and landing.
- · Picturisation of large areas is not practical.
- · Frequent landings for refueling increase the coast.

Marks :(4)

Hide Answer

Qn No. 11

Chapter Name: Akashakannukalum Arivinte Vishakalanavum

Qn.

11,'The Global Positioning System' is one of the most commonly used technology now. Make a description of this system.

Hint.

Helps sensing the latitudinal and longitudinal location and elevation of objects on the earth's surface along with the corresponding time.

In this system a series of 24 satellites placed at six different orbits between the altitudes 20000 and 20200 km above the earth's surface locate objects.

We can locate places with the help of the signals received from the satellites in our handheld device.

The GPS requires signals from at least four satellites to display information like the latitude, longitude, elevation, time, etc. in it.

Marks :(3)

Hide Answer

Qn No. 12

Chapter Name: Akashakannukalum Arivinte Vishakalanavum

12, Observe the images below and identify the remote sensing method used in capturing them.







Α

В

C

Hint.

- A. Terrestrial photography
- B. Aerial remote sensing
- C. Satellite Remote Sensing

Marks :(3)

Hide Answer

Qn No. 13

Chapter Name: Akashakannukalum Arivinte Vishakalanavum

Qn.

13, How are the overlap, stereo pair, and stereo scope correlated in the ariel remote sensing?

Hint.

Nearly 60% of the places depicted in the adjacent photo is included.-overlap,

Two such adjacent photographs are known as a stereo pair.

Stereoscope is the instrument that provides three dimensional view from stereopairs.

Marks :(3)

Hide Answer

Qn No. 14	Chapter Name:Akashakannukalum Arivinte Vishakalanavum
Qn. 14,Explain how remote sensing is classifie	ed on the basis of source of energy
Hint.	
Remote sensing done with the help of sola	ar energy is known as passive remote sensing.
Remote sensing done with the aid of artific	cial sources of energy is known as active remote sensing.
	Marks :(3)
Hide Answer	

Qn No. 15

Chapter Name: Akashakannukalum Arivinte Vishakalanavum

Qn.

15,'Layers are very important in Geographic Information System'. Explain

Hint.

Spatial information can be converted into different layers with the help of GIS softwares. If we convert the earth's surface features into layers we can easily prepare maps or tables of our preference from this.

Marks :(3)

Hide Answer

Qn No. 16	Chapter Name:Akashakannukalum Arivinte Vishakalanavum
Qn. 16,What is satellite remote sensing? N	ame the two types of artificial satellities?
	s of gathering information using the sensors mounted on satellites. so two as Geostationary and Sun synchronous satellites. Marks:(3)
Hide Answer	
Qn No. 17	Chapter Name:Akashakannukalum Arivinte Vishakalanavum
Qn. 17,What type of features in the map are	e used for network analysis? Write an example of this
Hint. analytical possibility.	
Linear features	
For example	
To find the cheapest route	
To find the toll-free path	
To find the busy path	
	Marks :(2)
Hide Answer	

Qn No. 18

Chapter Name: Akashakannukalum Arivinte Vishakalanavum

Qn.	
18,What is the differ	ence between Spatial Data and Attributes?
Hint.	
Spatial data.	
Latitudinal and long	itudinal positions of objects should also be given while preparing maps.
Such information is	known as spatial data.
Attributes – Qualitia	tive informationre pertaining to spatial data are known as attributes.
	Marks :(2)
Hide Answer	
Tilde Allswei	
Qn No. 19	Chapter Name:Akashakannukalum Arivinte Vishakalanavum
Qn.	
40 What are the five	
System (GIS)?	types of information that are required for data analysis in Geographic Information
Hint.	
Spatial Data	
Attributes	
	Marks :(2)
	Marks :(2)
Hide Answer	

Qn No. 20	Chapter Name:Akashakannukalum Arivinte Vishakalanavum
Qn. 20,How did a	erial remote sensing differ from terrestrial photography?
Hint. Terrestrial ph	otography is the process of taking images of terrestrial surfaces
_	nircrafts are used as a platform in aerial remote sensing.
Hide Answer	
Qn No. 21	Chapter Name:Akashakannukalum Arivinte Vishakalanavum
Qn. 21,, What is t	he use of Stereo Scope in the analysis of aerial images?
Hint. Stereoscope	is the instrument that provides three dimensional views from stereopairs.
The stereo pa	air will give a synoptic view of the area and will help in understanding the undulations of the
	Marks :(1)
Hide Answer	
Qn No. 22	Chapter Name:Akashakannukalum Arivinte Vishakalanavum

22, What is Remote sensing? How do sensors capture images? Hint. Remote sensing is the method of collecting information about an object, place or phenomenon with the aid of satellites without actual physical contact Instruments used for data collection through remote sensing are called sensors. Cameras and scanners are sensors. The sensors record the electromagnetic radiation reflected by objects. Marks :(2) Hide Answer **Qn No. 23** Chapter Name: Akashakannukalum Arivinte Vishakalanavum Qn. 23, Explain the method of depiction of Satellite Imagery? Hint. Scanners recognize the different objects on the basis of their spectral signatures and transmit the data to the ground control stations in digital form. These are analysed with the help of computers and transformed into images Marks :(2) Hide Answer

Qn No. 24

Chapter Name: Akashakannukalum Arivinte Vishakalanavum

24, What are the possibilities of overlay analyst	sis?
Hint.	
Overlay analysis is helpful in understanding t	the changes in the area of crops, the changes in
landuse, etc.	Marks :(2)
Hide Answer	
Qn No. 25	Chapter Name:Akashakannukalum Arivinte Vishakalanavum
Qn. 25,What are the two remote sensing methods	based on the source of the energy?
Hint. Active remote sensing and Passive remote se	ensing.
	ensing. Marks :(2)
Active remote sensing and Passive remote se	
Active remote sensing and Passive remote se	

26,Explain why 60% of the areas are repeated in two adjacent aerial photographys

Hint.

This is done for ensuring continuity and to obtain three dimensional vision with the help of stereoscope.

Marks :(2)

Hide Answer

Qn No. 27

Chapter Name: Akashakannukalum Arivinte Vishakalanavum

Qn.

27, Identify the correct statements.

- a. Remote sensing is the method of collecting information about an object, place or phenomenon with the aid of satellites without actual physical contact
- b. Remote sensing done with the help of solar energy is known as passive remote sensing
- c. Remote sensing done with the aid of artificial sources of energy is known as passive remote sensing
- d. Instruments used for data collection through remote sensing are called sensors.
- i. 'a', 'b' and 'c' are true
- ii. 'a' and 'b' and 'd' are true
- iii. 'a' and 'c' and 'd' are true
- iv. 'a', 'b' and 'c' are true

Hide Answer

Qn No. 28

Chapter Name: Akashakannukalum Arivinte Vishakalanavum

Qn.

28, What types of artificial satellites are used for information on natural resources, land use and groundwater?

Hint.

Sun synchronous satellites

Marks :(1)

Hide Answer

Qn No. 29

Chapter Name: Akashakannukalum Arivinte Vishakalanavum

Qn.

29, Which type of artificial satellites is used for communication?

2/20/22, 5:17 PM	QBMS
Hint.	
Geostationary satellites	
	Marks :(1)
	•
Hide Answer	
Qn No. 30	Chapter Name:Akashakannukalum Arivinte Vishakalanavum
Qn.	

30; What does spatial resolution mean in remote sensing?

Hint.

Spatial resolution is the size of the smallest object on the ground that a sensor can detect.

Marks :(1)

Hide Answer

Qn No. 31

Chapter Name: Akashakannukalum Arivinte Vishakalanavum

Qn.

С

31,Find out the correct statement from those given below.

a. The satellites in the INSAT range launched by India are Sun synchronous satellites

b. The IRS range of satellites launched by In	dia are Sun synchronous satellites
Hint. b. The IRS range of satellites launched by In	dia are Sun synchronous satellites Marks :(1)
Hide Answer	
Qn No. 32	Chapter Name:Akashakannukalum Arivinte Vishakalanavum
Qn. 32,Name the quantity of energy reflected by	each object?
a. Satellite Imagery	
b. Spatial Resolution	
c. Spatial Data	
d. Spectral Signature	
Hint. d. Spectral Signature	
	Marks :(1)
Hide Answer	
On No. 33	Chantor Namo: Akashakannukalum Arivinto Vishakalanavum

https://samagra.kite.kerala.gov.in/#/question-bank/page

33,Describe the analytical possibility of Buffer Analysis?

Qn.

Hint.

Buffer analysis is an analytical capability used for analyzing the activities around a point feature or at a definite distance along a linear feature.

Marks :(1)

Hide Answer

Qn No. 34

Chapter Name: Akashakannukalum Arivinte Vishakalanavum

Qn.

34, What is the name of the system that helps sensing the latitudinal and longitudinal location and elevation of objects on the earth's surface along with the corresponding time?

- a. Geographic Information System
- b. Remote Sensing
- c. Global Positioning System (GPS)
- d. Spatial Data

Hint.

c. Global Positioning System (GPS)

Marks :(1)

Hide Answer

Qn.

35, identify the correct statement	
a. Remote sensing done with the help of sola	ar energy is known as passive remote sensing.
b.Remote sensing done with the aid of artific	cial sources of energy is known as passive remote sensing.
Hint.	
a Remote sensing done with the help of sol	ar energy is known as passive remote sensing.
	Marks :(1)
Hide Answer	
Qn No. 36	Chapter Name:Akashakannukalum Arivinte Vishakalanavum
Qn.	
36. Why Remote sensing done with the help	of solar energy known as
passive remote sensing?	

Here the sensor does not emit energy.

Marks :(1)

Hide Answer

PRINT

Qn No. 1

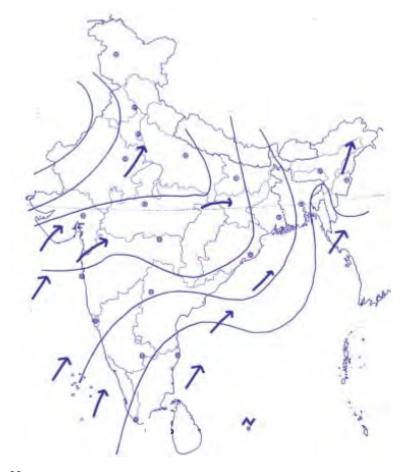
Chapter Name: Vyvidhyangalude India

Qn.

scert

The map shows the course of the monsoon winds. Observe the map and prepare a note based on the indicators below.

Indicators



Monsoon season

Characteristics of the wind

Hint.

South-west monsoon season

Any two features

	Marks :(4)
Hide Answer	
Qn No. 2	Chapter Name:Vyvidhyangalude India
Qn.	
2. Which type of soil is mostly found in northern mountain region	1
TIP . 4	
Hint. Mountain soil	
	Marks :(3)
Hide Answer	
Qn No. 3	Chapter Name:Vyvidhyangalude India
Qn.	
3. The distribution of rainfall is not uniform throughout India. Wh	at are the geographical reasons for this?
Show Answer	
Qn No. 4	Chapter Name:Vyvidhyangalude India
Qn.	Shaptor Hame. Vyvidnyangarude mula
ttbs://samagra.kite.kerala.gov.in/#/guestion-bank/page	2/27

2/20/22, 5:21 PM Which is the geographical division marked as 'A' in the map? Write two features of this region

Show Answer

Qn No. 5

Chapter Name: Vyvidhyangalude India

Qn.

Which are the geographical divisions marked as 'A,B,C,D' in the map?

Write one feature of each region



Hint.

- a. Northern mountain region
- b. Peninsular plateau
- c. Eastern coastal plain
- d. Great plains of the north

Marks :(4)

Hide Answer

Qn No. 6

Chapter Name: Vyvidhyangalude India

Qn.

C

Describe the characteristics of climatic phenomena in different parts of India during the winter and hot weather seasons.

Hint. С Winter December, January and February: (1) Temperature decreases from south to north (1) North India experience moderately hot during the day and extreme cold at night. Hot weather season In March and April (1), the temperature increasews towards the north than in the southern regions (1) due to the lack of ocean proximity. Marks :(6) Hide Answer Qn No. 7 Chapter Name: Vyvidhyangalude India Qn. Write down the length, breadth and aerial extent of the Himalayan mountain range.

Qn.
Write down the length, breadth and aerial extent of the Himalayan mountain range.

Hint.
2400 km. (1)

400 km to the west.,150 km to the east. (1)

5 lakh sq.km. (1)

Marks:(3)

Hide Answer

Qn No. 8	Chapter Name:Vyvidhyangalude India
Qn. Why is the northern great plain of India known as 'Granary of India'?	
Hint. Many crops are cultivated, including wheat, maize, paddy, sugarcand	e, cotton, and pulses. <i>Marks :(</i> 2)
Hide Answer	

Qn No. 9

Chapter Name: Vyvidhyangalude India

Qn.

Write down the major soils of India in terms of topography.

Hint.

Northern Highlands -mountain soil ,Dark brown or black coloured soil

Northern Great Plains-alluvial soil, desert soil

Peninsular Plateau - Red Soil and Black Soil,Laterite soil

coastal plain-Alluvial soil

Marks :(4)

Hide Answer

Qn	No.	10
----	-----	----

Chapter Name: Vyvidhyangalude India

Qn.

The following are some of the climatic phenomena experienced in India. In which season do each of them experience?

- **A-Western Disturbance**
- **B- Mango showers**
- **C-October heat**

Hint.

- A. Western Disturbances winter season
- b. Mango showers Summer
- c. October heat North-East monsoon

Marks :(3)

Hide Answer

Qn No. 11

Chapter Name: Vyvidhyangalude India

Qn.

Arrange the information in column B and C in accordance to column A.

Α

В

С

Mahanadi Kabani Mahabaleswar

Godavari Tel The Brahmagiri Ranges

Krishna Sabari Maikala Ranges

Kaveri Bhima Nasik

Hint.

A B C

Mahanadi Tel Maikala Ranges

Godavari Sabari Nasik

Krishna Bhima Mahabaleswar

Kaveri Kabani The Brahmagiri Ranges

Marks :(4)

Hide Answer

Qn No. 12

Chapter Name: Vyvidhyangalude India

Qn.

Name the hills included in the eastern highlands.

Hint.

Patkaibum, Naga Hills, Garo, Khasi, Jayantia, Mizo (1x4 = 4)

(any four)

Marks :(4)

Hide Answer

Qn No. 13	Chapter Name: Vyvidhyangalude India
Qn. Based on location, subdivision and width factors, compare the wes plain of India.	tern coastal plain and eastern coastal
Hint.	
The western coastal plain	
Location - Between the Arabian Sea and the Western Ghats.	
Subdivisions -Gujarat coastal plain, Konkan coastal plain and Malal	bar coastal plain.
Width-comparatively narrow	
East coastal Plain	
Location — Between the Bay of Bengal and the Eastern Ghats	
Subdivisions - Coromandel Coastal Plain and Northern Zircar Coast	tal Plain
Width- comparatively wide	Marks :(6)

Hide Answer

Qn No. 14

Qn.	
Prepare a note on the characterisstics of Himalayan rivers	
Hint.	
Extensive catachment area	
Intensive erosion	
Watertransport potential	
	Marks :(3)
Hide Answer	
Qn No. 15	Chapter Name:Vyvidhyangalude India
Qn.	
Qn. Prepare a description of the Indus and Ganga rivers based	on their origin, tributaries and lengths.
	on their origin, tributaries and lengths.
	on their origin, tributaries and lengths.
	on their origin, tributaries and lengths.

Indus - Manasarovar

Chapter Name: Vyvidhyangalude India

Indus River - 2280 km (India - 709 km)

River Ganges - About 2500 km

To write at least two tributaries (2)

Indus - tributaries - Jhelum, Chinab, Ravi, Beas, Sutlej

Ganga River and tributaries - Yamuna, Gomathi, Ghaghara, Gandak, Kosi

Marks :(6)

Hide Answer

Qn No. 16

Chapter Name: Vyvidhyangalude India

Ωn

The pairs below are from some of the peninsular rivers in India and their tributaries. Which of these is the wrong pair?

The Peninsula River The Tributary river

A Godavari Indravathi

B Krishna Tungabhadra

C Kaveri Amravathi

D Narmada Ib

2/20/22, 5:21 PM	QBMS
Hint. Narmada - Ib	
	Marks :(1)
Hide Answer	
Qn No. 17	Chapter Name:Vyvidhyangalude India
Qn. The mountain range in the so	uthern end of the Himalayas is losing continuity in many places.
A. What is the name of the Hir	nalayan range mentioned in the statement?
B. What is the average height	of this division?
C. Write another feature of this	s division

Hint.

B. Average height 1220 m (1)

A. The Siwalik range (1)

C. Broad flat Valleys (Dunes) (1)

Marks :(3)

Hide Answer

Qn No. 18	Chapter Name:Vyvidhyangalude India
Qn. Choose the soil most suitable for cotton cultivation .	
(Black soil, red soil, lateral soil, mountain soil)	
Hint.Black soil	Marks :(1)
Hide Answer	
Qn No. 19	Chapter Name:Vyvidhyangalude India
Qn. Which rock type is most abundant in the Deccan Plateau?	
Hint. Igneous rocks/basalt	
	Marks :(1)
Hide Answer	

Qn No. 20	Chapter Name: Vyvidhyangalude India
Qn. Which are the mountain ranges included in the Trans Himalayas?	
Hint. Karakoram, Ladakh and Saskar Hide Answer	<i>Marks</i> :(2)
Qn No. 21	Chapter Name:Vyvidhyangalude India
Qn. The peninsular plateau is called the store house of minerals. Why?	
Hint. Iron ore,coal, manganese, bauxite, limestone, etc. are the major mi minerals based industries are the main occupations.	nerals found here.Hence mining, and
	Marks :(1)
Hide Answer	

Qn No. 22

Chapter Name: Vyvidhyangalude India

Qn.

Write two example for local winds blowing in winter.	
Hint.	
Loo, Mangoshower	
	Marks :(1)
Hide Answer	
Tilde / tilewei	
Qn No. 23	Chapter Name: Vyvidhyangalude India
Qn.	
Most parts of the state of Rajasthan are desert. Why?	
Most parts of the state of Rajasthan are desert. Why?	
	le rainfall.
Most parts of the state of Rajasthan are desert. Why? Hint.	le rainfall. Marks :(1)
Most parts of the state of Rajasthan are desert. Why? Hint.	
Most parts of the state of Rajasthan are desert. Why? Hint.	
Most parts of the state of Rajasthan are desert. Why? Hint. In the western part of the Northern Great Plains there is very little.	
Most parts of the state of Rajasthan are desert. Why? Hint. In the western part of the Northern Great Plains there is very little.	
Most parts of the state of Rajasthan are desert. Why? Hint. In the western part of the Northern Great Plains there is very little.	

Which is the highest mountain peak in India?

Qn.

Hint.
Godwin Austin (Mount K2.)

Marks :(1)

Qn No. 25	Chapter Name:Vyvidhyangalude India
Qn. Which is the southernmost point of India?	
Hint. Indira Point Hide Answer	Marks :(1)

Qn.
Choose the capital of Lakshadweep.

(Kavarathi, Port Blair, Agathi, Minicoy)

2/20/22, 5:21 PM	QBMS
In . 4	
Hint. - Kavarathi	
	Marks :(1)
	marks .(1)
Hide Answer	
Tilde Allswei	
Qn No. 27	Chapter Name: Vyvidhyangalude India
Qn.	
Which is the longest river in Indian Peninsula?	

Hint. Godavari

Marks :(1)

Hide Answer

Chapter Name: Vyvidhyangalude India Qn No. 28 Qn. Which is the highest peak in the peninsular plateau? Hint.

Anamudi

Hide Answer	
Qn No. 29 Chapter Name:Vyvidhyangalude Ind	
Qn. What is the cause of winter rains in Punjab? What is the agricultural significance of this rainfall in India?	
Hint.	
Western disturbance	
Winter Rainfall in the Northern great plain, particularly in Punjab (1)	
These rains are very useful for winter crops (1) Marks :(
Hide Answer	
Qn No. 30 Chapter Name:Vyvidhyangalude Ind	
Qn. Analyse the role of jet streams in bringing the western disturbance to India.	
Hint. Jet streams play an important role in bringing the Western disturbance into India (1)	

Marks :(1)

The jet stream are the upper air winds in the troposphere.(1)

	Marks :(2)
Hide Answer	
Qn No. 31	Chapter Name:Vyvidhyangalude India
Qn. What are the major soils found in the peninsular plateau?	
Hint. Black Soil / Cotton Soil (1)	
Red soil(1)	
Laterite (1)	
	Marks :(3)
Hide Answer	
Qn No. 32	Chapter Name:Vyvidhyangalude India
Qn. Explain	
(i)The western disturbance	
(ii) The October heat	

Hint. (i) Western Disturbance is characteristic of winter (1)
During the winter, the intense low pressure that forms over the Mediterranean Sea moves eastward and reaches India. (1)
Causing winter rains in Punjab. (1)
(ii) October is hot during the north-east monsoon season.
The whole of India experiences a high temperature and humidity during the months of October to November, which heats up the daytime October heat. (1)
Marks :(3)
Hide Answer
Qn No. 33 Chapter Name:Vyvidhyangalude India
Qn No. 33 Chapter Name: Vyvidhyangalude India Qn. Prepare a note comparing the summer and winter seasons?
Qn.
Qn.
Qn. Prepare a note comparing the summer and winter seasons? Hint.
Qn. Prepare a note comparing the summer and winter seasons? Hint. Summer -
Qn. Prepare a note comparing the summer and winter seasons? Hint. Summer - March, April and May are experienced in India,

December-January and February are experienced in India,	
The Sun is over the southern hemisphere	
The influence of the western disturbance to India.	
	Marks :(3)
Hide Answer	
Qn No. 34	Chapter Name:Vyvidhyangalude India
Qn. List out the seasons in India	
Hint.	
Winter season (½)	
Summer season (½)	
Courthurset Manager (1/)	
Southwest Monsoon (1/2)	
Northeast Monsoon (1/2)	
	Marks :(2)
Hide Answer	
Qn No. 35	Chapter Name:Vyvidhyangalude India

Qn.	
What are the factors influencing the climate of India?	
Hint. Latitude (1)	
Physiography (1)	
Nearness to ecoan(4)	
Nearness to ocean(1)	
Altitude (1)	
Latitude (1)	
Physiography (1)	
Nearness to ocean(1)	
Altitude (1)	Marks :(3)
	mains .(0)
Hide Answer	

Qn No. 36

Chapter Name: Vyvidhyangalude India

Qn.

Where is the only volcano in India situated?

Hint.

The Barren Island(Andaman and Nicobar islands)

Marks :(1)

Hide Answer

Qn No. 37

Chapter Name: Vyvidhyangalude India

Qn.

Compare the Peninsular rivers and the Himalayan rivers

Hint.

Himalayan rivers

- Originating from the Himalayan Mountain ranges.
- · Extensive catchment area
- · Intensive erosion
- · Create gorges in the mountain region and take meandering course in the plains
- · High irrigation potential
- Navigable along the plains

Peninsular rivers

- Originate from the mountain ranges in the peninsular plateau.
- · Comparatively smaller catchment area
- · Intensity of erosion is less
- Do not create deep valleys due to hard and resistant rocks
- Less irrigation potential

• Navigation potential is lo

	Marks :(6)
Hide Answer	
Qn No. 38	Chapter Name: Vyvidhyangalude India
Qn.	
——	
which type of soil is seen in the northern mountain ranges?	
Hint. mountain soil	
	Marks :(1)
Hide Answer	
Qn No. 39	Chapter Name:Vyvidhyangalude India
Qn.	
Broad flat valleys seen along the Siwaliks ranges are called:	
11:4	
Hint. Duns	
	0.4/07

Marks :(1)

Qn No. 40

Hide Answer

Chapter Name: Vyvidhyangalude India

Qn.

Which mountain range is situated in the southernmost part of the Himalayas? Write any three features of this mountain range.

Hint.

Siwalik (1)

Situated to the south of the Himachal. (1)

Average height 1220 m (1)

The Himalayan rivers run across this mountain range and are losing continuity in many places.

Long and wide valleys are found. These are called duns (1x 3 = 3).

Marks :(4)

Hide Answer

Qn No. 41

Chapter Name: Vyvidhyangalude India

Qn.

How much does the northern mountain region influences in shaping the climate and life of India? Explain

Hint.

Have been protecting us from foreign invasions from the north since ancient times. (1)

Block the monsoon winds and cause rainfall throughout North India. (1)

Hint Prevent the dry cold winds blowing from the north from entering India during winter. (1)

Caused the emergence of diverse flora and fauna. (1)

Source region of rivers. (1)

Marks :(5)

Hide Answer

Qn No. 42

Chapter Name: Vyvidhyangalude India

Qn.

Describe the characteristics of South-West Monsoon in India.

Hint.

Two branches - the Arabian Sea and the Bay of Bengal

Arabyan Sea Branch

By the beginning of June, the Arabian Sea has been raining in Kerala. Presence of Western Ghats. Subsequently, it rains in Karnataka, Goa, Maharashtra and Gujarat, and as the wind enters Rajasthan, the rainfall is significantly reduced as it passes parallel to the Aravalli Ranges.

Hint

Bay of Bengal Branch

The Eastern Mountains area receives good rainfall ifrom the Bay of Bengal branch..

The Bay of Bengal branch gives good amount of rainfall to eastern mountain region.

Along the Northern Plain the amount of rainfall decreases towards the west.

Marks :(5)

Hide Answer

PRINT

Qn No. 1	Chapter Name:India Sambathika Bhoomisasthrom
Qn. 1.What are the raw materials neede	ed for the Iron and steel Industry?
Hint.	
Iron Ore, Coal, Manganese, Limesto	one,Dolomite (score 2 out of four) Marks :(2)
Hide Answer	
Qn No. 2	Chapter Name:India Sambathika Bhoomisasthrom
Qn. 2.Which of the following is a Kharif	f crop?
(Wheat, Vegetables, Paddy, Mustard	d)

Hint. Paddy

Marks :(1)

Hide Answer

Qn No. 3	Ch	apter Name:India Sambathika Bhoomisasthrom
Qn.		
3.The following ar	e some information about minerals in Ind	ia. Rearrange in a suitable order
Α	В	С
Gold	Photography	-Andhra Pradesh
Silver	Jewelery making	Dharkhand.
Bauxite	Insulator	Karnataka
Mica	aircrafts	Rajasthan
Hint.		
Gold - Jewelery making - Karnataka		
Silver - Photography - Rajasthan		
Bauxite- aircrafts-Dharkhand.		
Mica-Insulator-Andhra Pradesh		
		Marks :(4)
Hide Answer		

Qn No. 4

Chapter Name:India Sambathika Bhoomisasthrom

2/20/22, 5:23 PM I	QBMS
Qn. 4.Name the places were nuclear po	ower plants in Tamil Nadu are located
Hint. Kalpakkam, (1) Koodamkulam (1)	
Hide Answer	Marks :(2)
Qn No. 5	Chapter Name:India Sambathika Bhoomisasthrom
Qn. 5.Which state is the largest produc	er of sugarcane and cane sugar?
Hint.	

Uttar Pradesh

Marks :(1)

Hide Answer

Qn No. 6

Chapter Name:India Sambathika Bhoomisasthrom

Qn.

Which is the largest public sector undertaking in India?

Hint. Indian Railways

Marks :(1)

Hide Answer

Qn No. 7

Chapter Name:India Sambathika Bhoomisasthrom

Qn.

8. Which country has the largest railway network in Asia?

Hint. India

Marks :(1)

Hide Answer

Qn No. 8

Chapter Name:India Sambathika Bhoomisasthrom

Qn.

1

which authority is responsible of the Golden Quadrangle Super Highway'?

Hint. National Highway Authority	<i>Marks</i> :(1)
Hide Answer	

Qn.
10.Name the cities connected by the Golden Quadrangle Super Highway?

Hint.

Delhi, Mumbai, Chennai, Kolkata

Marks:(2)

Qn No. 10

Chapter Name:India Sambathika Bhoomisasthrom

Qn.
Which Indian city is known as 'CottonoPolis'?

(Mumbai, Ahmedabad, Chennai, Kolkata)

2/20/22, 5:23 PM	QBMS
Hint.	
Mumbai	
	Marks :(1)
Hide Answer	
Qn No. 11	Chapter Name:India Sambathika Bhoomisasthrom
Qn.	
	g the development of the road network?

Hint.
The physiography ,The level of economic development

Marks :(2)

Hide Answer

Qn No. 12

Chapter Name:India Sambathika Bhoomisasthrom

Qn.

13.' Mention the merits of Non-conventional sources of energy

Hint.

Cheap,renewable, environment friend	dly
	Marks :(3)
Hide Answer	
Qn No. 13	Chapter Name:India Sambathika Bhoomisasthrom
Qn.	
14.Write down the names of two nucle	ear power plants in India
Hint.	
Tarapur, Rawatbhata, Kalpakkam, Ko	odamkulam, Kaiga, Kakrapara and Narora
, , , , ,	Marks :(2)
Hide Answer	
Qn No. 14	Chapter Name:India Sambathika Bhoomisasthrom
Qn.	
Complete the blank spaces using the	e items given
A)Mineral fuels	
B Iron ore	

C Other Minerals	
D Gold, silver, copper and bauxite	
(Mica, Coal, petroleum ,Non ferrous metals, ,Ferrous metals)	
Hint.	
A.Coal- petroleum	
B.Ferrous metals	
C. Mica	
D.Non ferrous metals,	
	Marks :(5)
Hide Answer	

Qn No. 15

Chapter Name:India Sambathika Bhoomisasthrom

Qn.

1

Which is the largest rubber producing state in India?

(Kerala, Tamil Nadu, Madhya Pradesh and Uttar Pradesh)

Hint.

Kerala

Marks :(1)

Hide Answer

Qn No. 16	Chapter Name:India Sambathika Bhoomisasthrom
Qn.	
17.Name the high quality coffee seed produce in India	?
Hint. Arabica	
	Marks :(1)
Hide Answer	
On No. 17	Chapter Name India Sambathika Phaemicaethrom

Qn. 1 18.List out the geographical requirements for cotton cultivation in India • • • • Hint.

- Frost free growing season,
- 20° to 30° Celsius of temperature,
- · A small amount of annual rainfall
- · Black soil and alluvial soil are most suitable.

Marks :(5)

Hide Answer

Qn	No.	18
----	-----	----

Chapter Name:India Sambathika Bhoomisasthrom

Qn.

1

List the important region of Inland water transport in India.

•

Hint.

1

- Ganga-Brahmaputra rivers and their tributaries
- Godavari-Krishna rivers and their tributaries
- · Mandovi and Zuvari rivers of Goa
- · Backwaters of Kerala

Marks :(5)

Hide Answer

Qn No. 19	Chapter Name:India Sambathika Bhoomisasthrom
Qn. 1 22.Some major ports in India are given below. Mention	the states were they are situated
Port	States
Tuticorin	а
Kandla	b
Visakapattanam	С
Paradip	d
Hint.	
a Tamil Nadu	
b Gujarat	
c Andhra Pradesh d. Oddisah	

Marks :(4)

Hide Answer

Qn No. 20

Chapter Name:India Sambathika Bhoomisasthrom

Qn.

24. Classify the roads in India based on the construction and management.

Hint.

National Highways-linking the state capitals - The union ministry is responsible

State Highways -connecting the state capitals- State governments are responsible

District Roads-linking the district headquarters-maintained by the district panchayats.

Village Roads-ensuring the domestic movement, done by the local self governments

Marks :(6)

Hide Answer

Qn No. 21

Chapter Name:India Sambathika Bhoomisasthrom

Qn.

What are the common advantages of water transport?

•

Hint.

- The cheapest means of transport.
- · Does not cause environmental pollution.
- · Most suited for international trade.
- Suitable for large scale cargo transport

Marks :(4)

Hide Answer

Qn No. 22

Chapter Name:India Sambathika Bhoomisasthrom

Qn.

26. Which of the following is an incorrect pair

- A. Tarapur Maharashtra
- B. Rawat Bhata- Gujarat
- C. Kalpakkam Tamil Nadu
- D. Narora Uttar Pradesh

Hint.

B)Rawat Bhata - Gujarat

Marks :(1)

Hide Answer

Qn No. 23

Chapter Name:India Sambathika Bhoomisasthrom

Qn.

1Write two examples of conventional sources of energy. What are the limitations of conventinal sources of energy/

Hint.

- 1. Coal, Petroleum
- 2. These minerals are getting exhausted from the earth due to their non-renewable nature. Burning of these minerals creates large scale environmental pollution.

Marks :(3)

Hide Answer

Λ	NI a	24
L.JF1	IVA	74

Chapter Name:India Sambathika Bhoomisasthrom

Qn.

Write the names of two more iron ore types in India

- a
- b haematite
- c limonite
- d

Hint.

.a) Magnetite	
d) Siderite	
	Marks :(2)
Hide Answer	
Qn No. 25	Chapter Name:India Sambathika Bhoomisasthrom
Qn.	
Write non-conv	entional sources of energy? What are the advantages of these ?
Hint. • solar ene	rgy, wind energy , wave energy, tidal energy and biogas
• cheap, re	newable, environment - friendly
	Marks :(4)
Hide Answer	
Qn No. 26	Chapter Name:India Sambathika Bhoomisasthrom
Qn.	
30.Arrange the	columns B and C according to the information in column A.
1	

В

Α

С

Tata iron and steel company

Indian iron and steel company

Jamshedpur

odisha

Bhilai steel plant Sundargarh Jharkhand

Rourkela steel plant Hirapur Chhattisgarh

Hint.

A B C

Tata iron and steel company Jamshedpur Jharkhand

Indian iron and steel company Hirapur WestBengal

Bhilai steel plant Durg Chhattisgarh

Rourkela steel plant Sundargarh odisha

Marks :(4)

Hide Answer

Qn No. 27

Chapter Name:India Sambathika Bhoomisasthrom

Qn.

Sugar mills are situated close to sugarcane cultivating regions "Why?

Hint.

The sugarcane harvested must be immediately brought to the factories so as to extract the juice out of it. Otherwise the amount of sucrose in the sugarcane might decrease.

Marks :(3)

Hide Answer

Qn No. 28	Chapter Name:India Sambathika Bhoomisasthrom
Qn. Which of the fiber crops is mainly cultivated in West I geographical factors required for the growth of this c	
Hint. a)Jute	
b)High temperature	
Rainfall -150 cm	
Well drained alluvial soil	
	Marks :(4)
Hide Answer	
Qn No. 29	Chapter Name:India Sambathika Bhoomisasthrom
Qn. Write down the geographical conditions for the growt	h of rice

Hint.

High temperature (above 24° C) and

A good amount of rainfall (more than 150 cm)

Alluvial soil

Marks :(3)

Hide Answer

Qn No. 30	Chapter Name:India Sambathika Bhoomisasthrom
Qn.	
1	
Which of the following is not suits for Kharif crops?	
A. Harvesting at the beginning of the monsoon	
B. Harvested in early summer.	
C. Paddy is a Kharif crop	
D. The growth of Kharif crops requires a lot of rain	
Hint.	
Harvested in early summer	
	Marks :(3)
Hide Answer	
Qn No. 31	Chapter Name:India Sambathika Bhoomisasthrom

Qn.
Write the names of three cropping seasons in India?

Hint.
Kharif (1) Rabi (1) Zaid (1)Hint

Marks:(3)

Qn No. 32

Chapter Name:India Sambathika Bhoomisasthrom

Qn.

Answer the following

- A. Name the place were petroleum minging started in India
- B,Name the iorn and steel paint in India established with collaboration of Russia in 1964.
- C. River originating from the Mahabaleshwar hills.
- D. A mountain range parallel to the Arabian Sea

Hint.

- a Digboi (Assam)
- **b Bokaro Steel Plant (Jharkhand)**
- c Krishna,
- d Western_Ghats

Marks :(4)

Hide Answer

PRINT

Qn No. 1

Chapter Name: Dhanakarya Sthapanangalum Sevanangalum

Qn.

. Write down the main objectives of the Co-operative Banks.

Hint.

Hints

- Provide loans to the public.
- Protect the villagers from private money lenders
- Provide loans at low interest rate
- Encourage saving habit among people

Marks :(5)

Hide Answer

Qn No. 2

Chapter Name: Dhanakarya Sthapanangalum Sevanangalum

Qn.

Explain how electronic banking and core banking are helpful to the individuals.

Hint.

hints

Electronic banking

- Money can be sent and bills can be paid anywhere in the world from home
- Saves time
- Low service charge

Core Banking

· Banking services from one bank to another is made possible.

- ATM, debit card, credit card, net banking, tele banking, mobile banking, etc have been brought together.
- · Transactions have become simple.
- An individual can send money from his bank account to his friend's account elsewhere.

Marks :(4)

Hide Answer

Qn No. 3

Chapter Name: Dhanakarya Sthapanangalum Sevanangalum

Qn.

1

Identify the services provided by banks from the hints given.

- (a) Facility for banks to send money from one place to another.
- (b) The mechanism by which the bank is able to send money through message faster than mail transfer.

Hint.

Demand Draft (1)

Telegraphic Transfer (1)

Marks :(2)

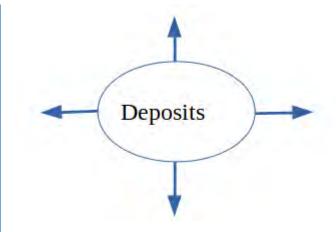
Hide Answer

Qn No. 4

Chapter Name: Dhanakarya Sthapanangalum Sevanangalum

Qn.

Complete the word web related to the types of deposits in Banks.



recurring deposit

Hint.

Savings deposit

Current deposit

Fixed deposit

Marks :(3)

Hide Answer

Qn No. 5

Chapter Name: Dhanakarya Sthapanangalum Sevanangalum

Qn.

The deposits received by commercial banks are mentioned below. Identify the types of deposits.

- (A) Depositing money in banks by individuals and institutions for a specific period of time.
- (B) Depositing a specific amount every month for a specified period of time.
- (C) Depositing and withdrawing money many times in a day.
- (D) Depositing the savings for a number of times and money can be withdrawn as they needed.

Hint.

Fixed deposit

Savings deposit

Current deposit	
Recurring deposit	
	Marks :(4)
Hide Answer	
Qn No. 6	Chapter Name:Dhanakarya Sthapanangalum Sevanangalum
Qn.	
How do current deposit differ from savings	deposit?
Hint.	
Current deposit	
 Facility to deposit and withdraw mone 	ey many times in a day.
 It does not receive any interest. 	
Savings deposit	
 Helps the public to deposit their savin 	igs.
Low interest rate	
Withdraw the money, subject to restrict	ctions.
(2x2 = 4)	
•	Marks :(4)
Hide Answer	

Qn No. 7	Chapter Name:Dhanakarya Sthapanangalum Sevanangalum
Qn. 1	
Write down the features of the following depo	osits.
Fixed Deposit	
Recurring deposit	
U:n4	
Hint.	
Fixed deposit	
Depositing money by individuals and in	nstitutions for a specific period of time.
The interest rate is calculated on the base.	asis of the time period for which the money is deposited.
The money can be withdrawn only afte	r the completion of the specific time period
Recurring deposit	
Receive a specific amount every month	h for a specified period of time.
The interest rate of recurring deposits	will be higher than that of saving deposits
(Write down the characteristics of each depo	osit) (1 x 2 = 2)
	Marks :(4)
Hide Answer	
Qn No. 8	Chapter Name:Dhanakarya Sthapanangalum Sevanangalum

Qn.	
	mer to withdraw money over and above the balance in his account.Name mers get this service from the bank?
Hint.	
Over Draft (1)	
This facility is provided to individ	uals who have frequent transactions with the bank.
Generally, this opportunity is prov	vided to individuals who maintain current deposits.
	Marks :(2)
Hide Answer	
Qn No. 9	Chapter Name:Dhanakarya Sthapanangalum Sevanangalum
Qn No. 9 Qn.	Chapter Name:Dhanakarya Sthapanangalum Sevanangalum
Qn.	Chapter Name:Dhanakarya Sthapanangalum Sevanangalum the commercial banks provide cash credit to the public?
Qn.	
Qn. What are the purposes for which	
Qn. What are the purposes for which the second sec	
Qn. What are the purposes for which the second sec	
Qn. What are the purposes for which the second sec	
Qn. What are the purposes for which the second sec	

Marks :(3)

Hide Answer

Qn No. 10	Chapter Name:Dhanakarya Sthapanangalum Sevanangalum
Qn. 1	
Commercial banks usually accept collateral t	to provide loans. Mention any two such collaterals.
Hint.	
Physical assets - gold, property documents	s, etc.
• Fixed deposit certificates.	
(Similar answers should be considered)	
	Marks :(2)
Hide Answer	

Qn No. 11

Chapter Name: Dhanakarya Sthapanangalum Sevanangalum

Qn.

1

Some banks are known as new generation banks. Why?

Hint.

Because of the rapid implementation of innovative trends in private banks

Marks:(1)

Hide Answer

Qn No. 12	Chapter Name:Dhanakarya Sthapanangalum Sevanangalum
Qn.	
Name the agency issuing one rupee note and	d its subsidiary coins in India.
Hint.	
1	
Central Finance Department (1)	
	Marks :(1)
	marko (1)
Hide Answer	

Qn No. 13

Chapter Name: Dhanakarya Sthapanangalum Sevanangalum

Qn.

Which type of deposit do you suggest to save the money to be used for higher education after three years?

Hint.

1Fixed Deposit (1)

Marks :(1)

Hide Answer

Qn No. 14

Chapter Name: Dhanakarya Sthapanangalum Sevanangalum

Qn.

Classify the following functions as those of Commercial Banks and Reserve Bank of India.

Receive deposits from the public

Controlling other banks

Guide the financial institutions.

Provide loans to the public

Acting as a banker to government.

Introduce the demand draft system.

Hint.

Functions of commercial banks

- · Receive deposits from the public
- · Providing loans to the public
- · Introducing demand draft system.

Functions of the Reserve Bank

- · Controlling other banks
- · Guide financial institutions
- Acting as a bank of government.

Marks :(3)

Hide Answer

Qn No. 15

Chapter Name: Dhanakarya Sthapanangalum Sevanangalum

Qn.

• RBI increases interest rate by 1%. Which of the functions of Reserve Bank is applied here?

Hint.

Controlling credit

Marks :(1)

Hide Answer

Qn No. 16

Chapter Name: Dhanakarya Sthapanangalum Sevanangalum

Qn.

Explain how Micro Finance helps the common man.

Hint.

- Helps in collective development by mobilising money from individuals.
- Helps to increase the standard of living of the poor.
- Encourages saving habit
- Makes use of the individual potential for group development.
- •Provides loans to members in need
- Starts small scale enterprises

 $(1 \times 4 = 4 \text{ (write any four)})$

Marks:(4)

Hide Answer

Qn No. 17	Chapter Name:Dhanakarya Sthapanangalum Sevanangalum
Qn.What is the main aim of Micro Finance?	
Hint.	
To provide different financial services include	ing micro credit to commons.
	Marks :(1)
Hide Answer	

Qn No. 18

Chapter Name: Dhanakarya Sthapanangalum Sevanangalum

Qn.

.Which of the following major institution provides financial protection to individual's life and health in India?

(KSFE, LIC, UTI, SBI)

Hint.

LIC

Marks :(1)

Hide Answer

Qn No. 19

Chapter Name: Dhanakarya Sthapanangalum Sevanangalum

Qn.

Write down the names of any two public sector mutual fund institutions.

Hint.
Unit Trust of India (UTI)
SBI Mutual Fund
Life Insurance Corporation Mutual Fund (LICMF)
(write any two) (2 x 1 = 2)

Hide Answer

Qn No. 20

Chapter Name: Dhanakarya Sthapanangalum Sevanangalum

Qn.

Which is the leading non-banking financial company in Kerala?

Hint.
KSFE

Marks:(2)

Qn No. 21

Chapter Name: Dhanakarya Sthapanangalum Sevanangalum

Qn.

What are the main services provided by non-banking financial companies?

Marks :(2)

Hint.

- Provide loans for hire purchases
- Provide loan for construction of house
- Provide gold loan
- Provide loan on the basis of fixed deposits
- Running chitty

(Write any four) $(1 \times 4 = 4)$

Marks :(4)

Hide Answer

Qn No. 22

Chapter Name: Dhanakarya Sthapanangalum Sevanangalum

Qn.

Write down the basic functions of non-banking financial institutions.

Hint.

Accept Deposits (1)

Provide Loans (1)

Marks :(2)

Hide Answer

Qn No. 23

Chapter Name: Dhanakarya Sthapanangalum Sevanangalum

Qn.

The following are the new banks emerged in the banking sector. Write down the main operational goal of each of them.

- (a) Bharatiya Mahila Bank
- (b) Payment Banks

2/20/22, 5:26 PM	QBMS
(c) Mudra Bank	
Hint.	
(a) Women Empowerment (1)	
	s, small scale industrialists and migrated employees(1)
(c) Provides financial help to small	Il scale entrepreneurs and micro finances.(1)
	Marks :(3)
Hide Answer	
Qn No. 24	Chapter Name:Dhanakarya Sthapanangalum Sevanangalum
QnDescribe the characteristics of Na	ABARD.
Hint. • Apex bank in India which function agriculture.	ons for the Rural Development (NABARD) development of villages and
• Unites all the banks which opera	ate for the development of villages.
* Provides financial assistance to	agricultural and handicraft and small scale industries etc
(3 x1= 3)	
	Marks :(3)
Hide Answer	
Qn No. 25	Chapter Name:Dhanakarya Sthapanangalum Sevanangalum

Qn.

Identify the specialised bank associated with the hints given below

- (a) Loans for export and import of products.
- (b) Provides help to establish new small scale industries and to modernise existing industries.
- (c) India's apex Bank for Rural and Agricultural Development

Hint.

- (a) Exim Bank of India
- (b) Small Industries Development Bank of India
- (c) NABARD

Marks :(3)

Hide Answer

Qn No. 26

Chapter Name: Dhanakarya Sthapanangalum Sevanangalum

Qn.

Describe the functioning of Co-operative Banks based on the indicators given below.

Indicators:

- · Major objectives of Co-operative Banks
- The different levels of co-operative banks
- Performance of Co-operative Banks

Hint.

Major objectives of Co-operative Banks (2)

- Provide loans to the public.
- Protect the villagers from private money lenders
- Provide loans at low interest rate
- Encourage saving habit among people

Different Levels of Co-operative Banks (2) State Co-operative Bank

District Co-operative Banks

Primary Co-operative Banks

Working principle of co-operative banks (1)

Co-operation, self-help and mutual aid

Marks :(5)

Hide Answer

Qn No. 27

Chapter Name: Dhanakarya Sthapanangalum Sevanangalum

Qn.

List any three benefits of electronic banking.

Hint.

Money can be sent and bills can be paid anywhere in

the world from home

- Saves time
- Low service charge

 $(3 \times 1 = 3)$

Marks :(3)

Hide Answer

Qn No. 28

Chapter Name: Dhanakarya Sthapanangalum Sevanangalum

Qn.

Explain electronic banking and core banking.

Hint.

Electronic Banking

Electronic banking is a method by which all transactions can be carried out through net banking and tele banking without the assistance of banking equipment or employees.

Electronic banking is an innovative way of doing transactions.

Core Banking (2)

Branches of all banks are brought under a central server, with banking services from one bank to another bank is made possible.

Marks :(4)

Hide Answer

Qn No. 29

Chapter Name: Dhanakarya Sthapanangalum Sevanangalum

Qn.

Some of the facilities and services offered by banks are given below. Specify them.

- A. Demand Draft
- **B.** Telegraphic Transfer
- C. ATM

Hint.

- A. Demand draft is the facility provided by the banks to send money from one place to another.
- B. The mechanism by which the bank to sends money through message. It is faster than mail transfer.
- C. Withdrawal of money at any time without going to the bank. $(3 \times 1 = 3)$

Marks :(3)

Hide Answer

Qn No. 30	Chapter Name:Dhanakarya Sthapanangalum Sevanangalum
Qn.	
1	
What are the precautions to	be taken while using an ATM card?
Hint.	
Make sure that there is no	one at the counter.
• Do not share the ATM Pers	onal Identification Number
(PIN)	
	nt on receiving the receipt of money withdrawal.
Do not carelessly throw av	vay the receipt
$(1 \times 4 = 4)$	
	Marks :(4)
Hide Answer	
Qn No. 31	Chapter Name:Dhanakarya Sthapanangalum Sevanangalum
Qn.	
Explain the main functions	of the commercial banks.

Hide Answer

Hint.

For explaining about deposits: (3)

For explaining about loans (2)

Marks :(5)

Qn No. 32

Chapter Name: Dhanakarya Sthapanangalum Sevanangalum

Qn.

Explain the three stages of the growth of the banking sector in India.

Hint.

The period from 1770 to 1969 - Banks of the British East India Company (2)

The period from 1969 to 1990-Nationalization of Banks (2)

Since 1991 - New Generation Banks (2)

(Explain each-3 \times 2 = 6)

Marks :(6)

Hide Answer

Qn No. 33

Chapter Name: Dhanakarya Sthapanangalum Sevanangalum

Qn.

Banks operate on the basis of general rules and regulations. Substantiate the statement based on the various functions of the banks.

Hint.

Accept deposits from individuals, institutions and government (1)

Loans are provided to individuals, institutions and the government. (1)

Collect the loan amount with interest. (1)

Give back the deposit amount with interest.(1)

Marks :(4)

Hide Answer

Qn No. 34	Chapter Name:Dhanakarya Sthapanangalum Sevanangalum
Qn.	
Name any two commercial banks that yo	ou know.
Hint.	
Bank of India	
Bank of Canara	
Vijaya Bank	
Bank of India	
(To write the name of any two commerci	ial banks) (2 x 1 = 2)
	Marks :(2)
Hide Answer	

Qn No. 35

Chapter Name: Dhanakarya Sthapanangalum Sevanangalum

Qn.

1

Mutual fund institutions are one of the non-banking financial institutions. Mention the names of other two such institutions.

Hint.

Non-banking finance companies (1)

Insurance Companies (1)

Marks :(2)

Hide Answer

Qn No. 36	Chapter Name:Dhanakarya Sthapanangalum Sevanangalum
Qn.	
Explain the functions of the Reserve Bank of	f India.
Hint.	
Indicators	
(write short notes on printing of currency, co	ontrolling credit, banker to government and banker's bank.)
	Marks :(4)
Hide Answer	

Qn No. 37	Chapter Name:Dhanakarya Sthapanangalum Sevanangalum
Qn. One of the functions of the Reserve Bank of	India is given below. Write down the other functions.
Printing of currency	

Hint. **Controlling credit** Banker to government Hide Answer

Banker's bank $(3 \times 1 = 3)$

Marks :(3)

Qn No. 38

Chapter Name: Dhanakarya Sthapanangalum Sevanangalum

Qn.

Which of the following banks is related to the working principles of Co-Operation, Self help and Mutuel help?

(New gneration Banks, Commercial Banks, Co-Operative Banks, Specialised Banks)

Hint.

Hints:

Co-Operative Banks (1)

Marks :(1)

Hide Answer

Qn No. 39

Chapter Name: Dhanakarya Sthapanangalum Sevanangalum

Qn.

Differentiate Mail Transfer and Telegraphic Transfer.

Hint.

Hints:

Mail Transfer

Banks provide an opportunity to

transfer money from anywhere in
the world either to one's own
account or to someone else's
account. This service is called mail
transfer. (2)
Telegraphic transfer
 It is themechanism which can transfer
money through a message. It is
faster than mail transfer. (2)

Marks :(4)

Hide Answer

PRINT

Qn No. 1	Chapter Name:Upabhokthavu Samthripthiyum Samrakshanavum
Qn. 1. Questions	
What all things can be included in the spresented in the school on World Cons	
Hint.	
Consumption, Consumer	
Instances where customers are being n	nanipulated or exploited
Consumer Protection Laws	
Consumer Court :Structure and Powers	3
Consumer Rights	
(5x 1 = 5 - explain any 5)	
	Marks :(5)
Hide Answer	
Qn No. 2	Chapter Name:Upabhokthavu Samthripthiyum Samrakshanavum

Qn.

2.Questions

/20/22, 5:28 PM	QBMS
What activities can you suggest for co	nsumer education programmes?
Hint. Awareness programmes	
Participation in consumer organization	n
Interventions in Consumer Problems	
(Answers of the same nature must be	accepted) 3 x1
	Marks :(3)
Hide Answer	
Qn No. 3	Chapter Name:Upabhokthavu Samthripthiyum Samrakshanavum
Qn. 3. Which company certifies the quality	of goods and services in more than 100 countries including India?
(BIS, ISI, ISO, FPO)	
Hint. ISO	
	Marks :(1)

Qn No. 4

Hide Answer

Chapter Name: Upabhokthavu Samthripthiyum Samrakshanavum

Qn.

4. How does the symbol given below help the customer?



Hint.
Hint

Ensures purity of gold ornaments

Ensures quality of goods and institutions

Marks :(2)

Hide Answer

Qn No. 5

Chapter Name: Upabhokthavu Samthripthiyum Samrakshanavum

Qn.

6. Questions

Which of the following is a department for food quality assurance?

(Department of Drugs Control, Food Safety Department, Food Safety and Standard Authority of India, Legal Metrology Department)

Hint.

Department of Food Safety

Marks :(1)

Hide Answer

Qn No. 6

Qn. What is the main responsibility of the Food Safety and Standard Authority of India?	
Hint. Ensures quality of food at various stages of production, distribution, storage, sales and import. (1)	
Marks :(1)	
Hide Answer	
Qn No. 7 Chapter Name:Upabhokthavu Samthripthiyum Samrakshanavum	
Qn. What are the arguments you make in a debate on 'Advertisements are good or bad'?	
Hint. To assert that Advertisements are good	
To identify different products	
Commerce is encouraged	
To understand price and quality	
Occupation	
To justify that Advertisements are harmful	
The possibility of being fooled	

Chapter Name: Upabhokthavu Samthripthiyum Samrakshanavum

Price increase

Quality is not considered	
(Any two)	
	Marks :(4)
Hide Answer	
Qn No. 8	Chapter Name:Upabhokthavu Samthripthiyum Samrakshanavum
Qn. 9. Questions	
Consumer courts are the guards of consumer protection. Substantiate.	
Hint. Hint	
To write down any of the three objective	s of consumer courts. (3)
(Provides justice to the consumer, inclu	ding compensation for dealing in consumer disputes,
Creates confidence in customers, Help t	he customer legally)
About District / State / National Consum	er Courts (2)
	Marks :(5)
Hide Answer	

Qn No. 9	Chapter Name:Upabhokthavu Samthripthiyum Samrakshanavum
Qn. 10. Write two examples of cons	sumer habits that result from providing consumer education.
Hint. Ask for a bill while purchasing	(1)
Beware of measurement and w	reight (1)
Beware of the quality, packing a	and weight of the goods.
(Similar answers should be cor	nsidered.)
	Marks :(2)
Hide Answer	
Qn No. 10	Chapter Name: Unabhakthayu, Samthrinthiyum Samrakahanayum
QII NO. 10	Chapter Name:Upabhokthavu Samthripthiyum Samrakshanavum
Qn. 11.Questions	
Prepare a brochure on the need	d for consumer education
Hint. Hint	
To gain knowledge about produ	ucts and services. (1)

To gain access to the right choice. (1)

To become aware of consumer of rights. (1)

Hide Answer

Hide Answer

Qn No. 11	Chapter Name:Upabhokthavu Samthripthiyum Samrakshanavum
Qn. Write down two activities that will suppo	rt consumer education.
Hint. Awareness (1)	
Observance of the National Consumer Da	ay (1)
	Marks :(2)

Qn. Social interaction ensures customer satisfaction. Validate the statement. Hint. Consumer Organizations (1) Consumer Education (1) Submission of Public Interest litigation (1) Media Support (1)

(Answers of the same nature should be considered.)

Marks :(4)

Hide Answer

Qn No. 13

Chapter Name: Upabhokthavu Samthripthiyum Samrakshanavum

Qn.

What is the symbol for the quality of agricultural and forest products?

(ISI, BIS, CE, Agmark)

Hint.

Agmark

Marks :(1)

Hide Answer

Qn No. 14

Chapter Name: Upabhokthavu Samthripthiyum Samrakshanavum

Qn.



- a) What does the symbol represent?
- (b) On what products can this symbol be seen?
- (c) Name the organization that gives this seal?

2/20/22, 5:28 PM	QBMS
Hint. (a) Specific quality of products. (1)	
(b) Electrical Equipments / Cement / Pape	er / Paint / Gas Cylinder (1)
(c) BIS -Bureau of Indian Standard (1)	Marks :(3)
Hide Answer	
Qn No. 15	Chapter Name:Upabhokthavu Samthripthiyum Samrakshanavum
Qn. Write down the functions of the department	ents given below.
(a) Department of Legal Metrology	
(b) Department of Food Safety	
(c) Department of Drugs Control	
Hint. Hint	
(a) Ensures measurement-weigh quality.	(1)

Hide Answer

(b) Ensuring quality of food. (1)

(c) Ensuring the quality and safety of medicines. (1)

Marks :(3)

Qn No. 16	Chapter Name:Upabhokthavu Samthripthiyum Samrakshanavum		
Qn. 18.Questions			
Identify the consumer protection acts f	for each cases from the given hints.		
(a) The Act protects the consumer from	n looting, hoarding and blackmail.		
(b) Violation of warranty, and after-sale	s service are covered by this Act.		
Hint. (a) The Essential Commodities Act: 199	55 (1)		
(b) Sale of Goods Act, 1930			
	Marks :(2)		
Hide Answer			
Qn No. 17	Chapter Name:Upabhokthavu Samthripthiyum Samrakshanavum		
Qn. 19. In addition to the Consumer Protec and their years of implementation are I	tion Act of 1986, some of the existing laws for consumer protection listed below. List them correctly.		
Essential Commodities Act, Sale of Go and Measures Act	oods Act , Agriculture Produce (Grading and Marking) Act, Weights		
1937, 1930, 1976, 1955			
Hint.			

Hint

Essential Goods Act: 1955 (1)

Hint. Replacing Goods (1) Refunds (1) Compensation for the losses (1) (Similar answers should be considered) Hide Answer) Marks :(3)
Replacing Goods (1) Refunds (1) Compensation for the losses (1) (Similar answers should be considered	
Replacing Goods (1) Refunds (1) Compensation for the losses (1)	
Replacing Goods (1) Refunds (1) Compensation for the losses (1)	
Replacing Goods (1) Refunds (1)	
Replacing Goods (1) Refunds (1)	
Replacing Goods (1)	
Qn. 20. Write down some compensations fo	or consumer disputes obtained through consumer courts.
Qn No. 18	Chapter Name:Upabhokthavu Samthripthiyum Samrakshanavum
Hide Answer	
	Marks :(4)
Weights and Measures Act, 1976	
	ing) Act-1937
Agriculture Produce (Grading and Mark	
Commodity Sales Act: 1930 (1) Agriculture Produce (Grading and Mark	in v) A -4 4007

Qn.

Hint. Hint In case of damaged goods (1) In case of service shortcomings (1) (Similar ideas should be considered)
Hint In case of damaged goods (1) In case of service shortcomings (1)
In case of damaged goods (1) In case of service shortcomings (1)
In case of service shortcomings (1)
(Similar ideas should be considered)
Marks :(2)
Lida Anamar
Hide Answer
Qn No. 20 Chapter Name:Upabhokthavu Samthripthiyum Samrakshanavum
Qn.
22.
Questions
Write down a situation where advertisements leads to consumer disputes.
Hint.
Provide misleading advertisements to accelerate sales (1)
(Give score for similar ideas.)
Marks :(1)
Marks :(1)

Qn No. 21

Chapter Name: Upabhokthavu Samthripthiyum Samrakshanavum

Qn.

23.Questions
Simple procedures are one of the main features of consumer courts. Validate
Hint.
Complaint should be submitted on white paper only (1)
Minimum fee -according to the value of the compensation sought by the petitioner.(1)
Marka (2)
Marks :(2)
Hide Answer
Qn No. 22 Chapter Name:Upabhokthavu Samthripthiyum Samrakshanavum
Qn.
24.Questions
Write down two objectives of consumer courts.
Hint. Hint
Provide justice to the consumer, including compensation.
Build confidence in customers.
Give legal support

(Write $2 \times 2 = 2$)

Marks :(2)
Hide Answer

Qn.
25.Questions

Specify the structure of the State Consumer Dispute Redressal Commission.

Hint.
President and two members (1)

At least one women member.(1)

The State Government has the power to appoint more members (1)

Marks:(3)

Qn No. 24

Chapter Name: Upabhokthavu Samthripthiyum Samrakshanavum

Qn.

26.Questions

Write the names of the consumer court to which the following jurisdiction belong.

(a) Consumer complaints are settled and adjudicated on consumer disputes up to Rs 20 lakh.

2/20/22, 5:28 PM	QBMS
(b) settling disputes requiring compensation	ation above Rs. 20 lakhs but up to
rupees one crore	
(c) settling disputes of above rupees on	e crore
Hint.	
(a) District Consumer Dispute Resolutio	n Forum (1)
(b) State	
(c) National	
	Marks :(3)
Hide Answer	
Qn No. 25	Chapter Name:Upabhokthavu Samthripthiyum Samrakshanavum
Qn.	
27Questions	
Write down any two rights in the Consu	mer Protection Act of 1986?
Hint.	
Digité to mustaction from sale of constant	hat would have life and property (4)
Right to protection from sale of goods t	nat would narm life and property (1)
Diabéte Information on Overlite of the st	and comices (4)
Right to Information on Quality of goods	s and services (1)

The right to consumer education.

(Any two)

Right to access to goods and services at reasonable prices.

The right to settle disputes before appropriate forums.

Marks :(2)

Hide Answer

Qn No. 26	Chapter Name:Upabhokthavu Samthripthiyum Samrakshanavum
Qn. 29 What do we expect while buying goo	ods and using services?
Hint. Hint	
Quality (1)	
Reliability (1)	
Post-Service (1)	
(Scores must be given for any other rele	evant answers)
	Marks :(3)
Hide Answer	

Qn No. 27

Chapter Name: Upabhokthavu Samthripthiyum Samrakshanavum

Qn.

Specify what consumer and Consumption are.

Hint.

A consumer is a person who purchases and uses

goods and services by paying or agreeing to pay a price. (1)

Consumption is the use of goods and services to satisfy human needs. (1)

Marks	٠,	(2)
iviai no	- 1	'

Hide Answer

Qn No. 28	Chapter Name:Upabhokthavu Samthripthiyum Samrakshanavum
Qn. 31.Questions	
Write down the reasons for creating a s	situation when you have to buy water and air.
Hint. Lack of resources (1)	
Developmental activities at the cost of I	nature (1)
Unscientific Consumption (1)	
(Other similar answers should be consi	idered) Marks :(3)
	inding .(3)
Hide Answer	

Qn No. 29 Chapter Name: Upabhokthavu Samthripthiyum Samrakshanavum Qn.



(;	a)	How do the	symbols menti	oned above hel	p the consumer in g	general? (1)
١.	~,		Cymbolc mom	oniou uporo noi	p and domounion in §	300.a (

Hint.

Hint

- (a) These symbols help the customer to ensure the quality of goods and institutions. (1)
- (b) BIS Bureau of Indian Standards, ISI seal to ensure the quality of products. (1)

FPO-

It certifies the safety and quality of products processedfrom fruits and vegetables. FPO is the short form of Food Products Order.

CE-International symbol to certify the safety of electronic and electrical equipments

Marks :(4)

Hide Answer

Qn No. 30

Chapter Name: Upabhokthavu Samthripthiyum Samrakshanavum

Qn.

Do you think consumers are being cheated by the sale of outdated goods.?

Substantiate your answer.

Hint.

Quality goods (1)

Exploitation (1)

Manipulation (1)

Marks :(3)