ഉജ്ജ്വലം

SSLC SELF EVALUATION MATERIAL- 2020-21(2) TIRUR EDUCATIONAL DISTRICT HEADMASTER FORUM SOCIAL SCIENCE (SET 1)

Time: 45 Minutes
Total Score:20

STANDARD - X

Instructions

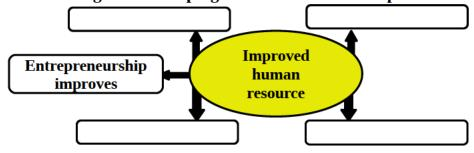
- 10 Minutes cool off time.
- This time can be used to read questions, choose favourites and plan answers.
- Read and understand the instructions for each question and write the answer.
- Score and time should be considered when writing the answer.
- The maximum score for question 1 to 11 will be 20.
- 1) Questions a to d carry 1score each.
 - a) Which is the tallest peak in India?
 - (i. Mount Everest, ii. Mount K₂,iii. Anamudi peak.)
 - b)The southernmost major port of India.
 - (i. kochi, ii. Kandla, iii. Tuticorin.)
 - c)Which bank is known as the Banker's Bank?
 - (i. Reserve bank of India, ii. State bank of India, iii. Canara bank)
 - d)Who formed the Forward bloc political party?
 - (i.Gandhiji, ii.C R Das, iii.Subhash Chandra Bose.)

Questions 2 to 7carry 3 score each.

- 2) What are the features of the eastern coastal plain of India.
- 3) What are the major recommendations of the national education policy of 1986.
- 4) What are the major types of soils found in the Peninsular Plateau? Specify their features.
- 5) Explain the importance of "Vaikkom sathyagraha".
- 6) Explain how healthy persons can participate in the progress of a country.
- 7) Boycotting election was one of the feature of Non-co-operation movement .List out the other features.

Questions 8 to 10 carry 4 score each.

- Explain the role played by Sardar Vallabhai Pattel and V.P Menon in the integration of princely states into the Indian union.
- 9) The advantages in developing human resource. Complete the word web.



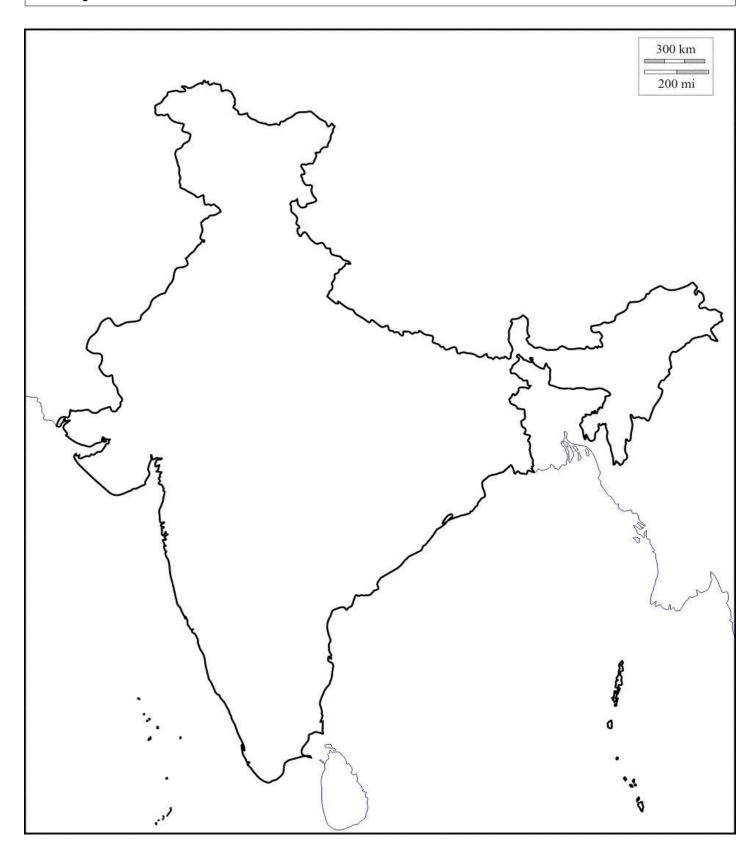
- 10) Mark and label the following Geo information in the outline map of India.
 - a) Patkai Bum b) Karakoram c) Godavari d) Malwa plateau

OR

a)Vindhya ranges b)ChottaNagpur Plateau c)Kachchh Peninsula d)River Indus

Question No 11 carry 6 score

- 11) Evaluate Gandhi's role in the Indian independence movement on the basis of the following hints.
 - ♦ Non- co-operation movement
 - ◆ Civil disobedience
 - ♦ Quit India movement




ഉജ്ചലം

SSLC SELF EVALUATION MATERIAL- 2020-21 (2) TIRUR EDUCATIONAL DISTRICT HEADMASTER FORUM SOCIAL SCIENCE (SET 2)

Time: 45 Minutes STANDARD - X Total Score:20

Instructions

- 10 Minutes cool off time.
- This time can be used to read questions, choose favourites and plan answers.
- Read and understand the instructions for each question and write the answer.
- Score and time should be considered when writing the answer.
- The maximum score for question 1 to 11 will be 20.
- 1) Questions a to d carry1 score each.
 - a) Which statement is correct about Himalayan rivers?
 - (i. Smaller catchment area, ii. Intensity of erosion is less, iii. Create gorges.)
 - b) The Indian city known as "Cottonopolis"
 - (i. Chennai, ii. Kolkata, iii. Mumbai.)
 - c) Who led the Dharasana Salt Satyagraha?
 - (i. Subhash Chandra Bose, ii. Sarojini Naidu,iii. Aruna Asaf Ali.)
 - d) Name the bank which aims at "co-operation, self-help, mutual assistance".
 - (i. Co-operative banks, ii. Commercial banks, iii. Development banks.) Question 2 to 7carry 3 score each
- 2) Explain the importance of the Northern mountain region.
- 3) List out the achievements of independent India in the field of science?
- 4) Make a short note on the life of the people in the coastal plains?
- 5) Who led the Khilafat movement in India? Explain the circumstance that led Gandhiji to support the Khilafat Movement.
- 6) What are the qualitative factors that improve the labour potential?
- 7) Ensuring law and order is one of the duties of the government .Write the other duties. Questions 8 to 10 carry 4 score each.
- 8) What are the main principles of India's foreign policy?
- 9) How education helps in the development of a country. Complete the flowchart.



- 10) Mark and label the following Geo information in the outline map of India.
 - a) River Kaveri, b) Mount K_2 , c) Mizo hills, d) Satpura ranges.

OR

- a) Aravalli ranges, b) River Tapti, c) Naga hills, d) River Mahanadi. Question no 11 carry 6 score
- 11) Evaluate the role of Subhash Chandra Bose in Indian freedom struggle.

