



ഫസ്റ്റ്ബെൽ – അനുബന്ധ പഠനസഹായകസാമഗ്രി

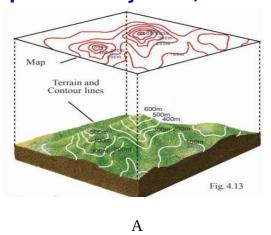
UNIT&LO:LANDSCAPE ANALYSIS THROUGH MAPS CONTOUR ANALYSIS

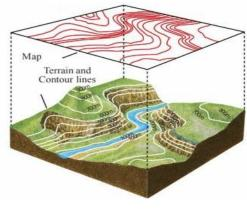
Subject:Social Science Date26:11.20 Class:10

Work Sheet No:34 Class link:



1)'A' and 'B' are the pictures of contour lines and the shape of landforms represented by them, What are contour lines?







В

2). A few terms related to contour lines are given below. Define them

a)Contour values .....

b)Contour interval .....

3 What are the things that can be assessed from the contour lines drawn in topographic maps?

A	
В	
С	

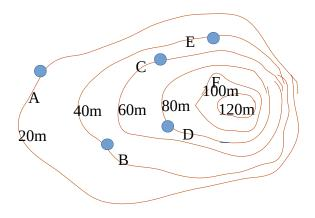








## 4, Analyse the contour and answer the following questions





- i) What are the contour values?
- ii)What is the contour interval?
- iii) Which among the following points have approximately the same elevation? Justify your answer
- a)C and D
- b)D and E
- c) B and E
- iv) Which side of the contour is more steep? Justify your answer
- a)North side
- b) South side
- c)West side
- d)East side



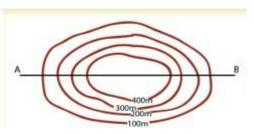


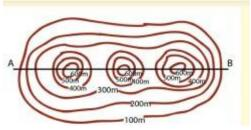
## Silent BellS



ഫസ്റ്റ്ബെൽ – അനുബന്ധ പഠനസഹായകസാമഗ്രി

5. Find the shape of the landforms represented by the following contour patterns







## 6.Match the contours in column A with appropriate landform shapes in column B

Contour A	Shape of landform B
1 (6 (6))	A
2	В
3	C
4	D
5	E
6	F



