# SUMMATIVE ASSESSMENT - I - 2016 - 2017 SOCIAL STUDIES (English Version) PART - A & B

VI Class] (Max.Marks: 80) [Time: 2:45 Hrs.

Marks: 60 Part - A

#### Instructions:

- 1. 15 minutes are allotted to read the question paper and 2.30 Hrs. for writing answering.
- 2. Part A must be answered in a separate answer sheet.
- 3. Students can take along the Part A Question paper with them.
- 4. Map and Part B (bit paper) should be tied to the answer sheet and handover to the invigilator.

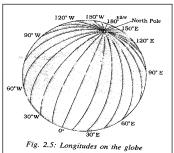
#### **Section - I**

Note: 1) Answer all the questions.

2) Each question carries 2 marks.

4X2 = 8

- 1. What kind of changes are taking place in Penamakuru village?
- 2. Why do you think the earliest people did not wear cotton and woollen clothes?
- 3. If the 'panch' did injustice what alternatives tribes have?
- 4. 1) What are the two main longitudes?
  - 2) What is the other name of Greenwich line?



**Section - II** 

Note: 1) Answer all the questions.

2) Each question carries 4 marks.

5X4=20

5. List three ways in which the present lives of farmers and herders are different from that of the Neolithic people?

- 6. Write a story about a slave of Jahapati who travelled from the village to city of Pataliputra with his master?
- 7. What are the uses of sketch map?
- 8. What do you mean by Gana? How were they different from the kingdoms ruled by kings?
- 9. Prepare a list of domesticated animals and agricultural products of earliest people and write a few lines about each of them?

#### **Section - III**

Note: 1) Answer all the questions. There is internal choice for each question.

2) Each question carries 8 marks.

4x8 = 32

10. Can you point out the difference between the way villages are managed today and in the time of Mahajanapadas?

(OR)

Why do plains like the Krishna delta have a very dense settlement?

11. The early people drew pictures of animals and hunting scenes on the walls of many caves and rock shelters. Different colour stones were ground and mixed with animal fat. Pictures were then painted on rocks with bamboo brushes. Perhaps drawing pictures like these had some religious importance for them.

#### Read the above para and comment on it.

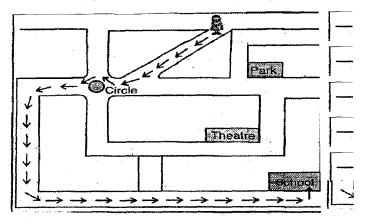
(OR)

In most of the villages there were craft persons like blacksmiths who made tools necessary for agriculture (like ploughshares, sickles, axes, arrows etc), potters who made pots for cooking and storing grains; carpenters who made carts, ploughs, furniture etc., and weavers who wove cloth for the villagers. Probably the grihapatis gave them grains in return for their products. These products were necessary for agriculture, but the grihapatis may not have had the time or skill to make them.

Read the above para and comment on it.

#### SET - II

12. Observe the following picture and answer the given questions.



#### Questions:

- 1. How can Ramani go to her school?
- 2. In which direction of the circle is the theatre?
- 3. In which direction of the park is the circle?
- 4. In which direction of the school is the park?

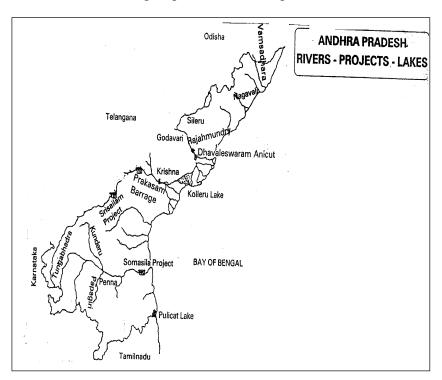
#### (OR)

Archaeologists believe that around five thousand years ago, hunters of these areas began to rear cattle. The cattle were pegged in special places where a lot of cow dung was accumulated and dried. They were probably set fire on festival days causing the ashmounds. Such ashmounds are found in Kurnool, Mahaboobnagar and Ananthapuram Districts. Alongwith cow dung ash, neolithic stone axes, stone blades and rudimentry hand made pots were also found. After a few thousand years many of these people also started cultivating crops and settling down in villages.

## Read above the para and answer the questions.

- 1. How many years ago hunters began to rear cattle?
- 2. How do they setup fire on festival days?
- 3. In which districts we find ashmounds?
- 4. Alongwith cowdung ash Archaeologists have also found?

13. Observe the following map and answer the questions.



# Questions:

- 1. Name the two main cities from where the two deltas begin?
- 2. Find out the names of atleast two rivers that join the Krishna?
- 3. There are two dams on the river Krishna, find out their location?
- 4. There is dam on the Godavari river. Find out.

### (OR)

# Locate the following in the World map.

1. Pacific Ocean	2. India	3. Africa
4. The Indian Ocean	5. Australia	6. Europe
7. Asia	8. Arctic Ocean	



**Total** 

# SUMMATIVE ASSESSMENT - I - 2016 - 2017 SOCIAL STUDIES

(English Version) PART - B

A.S - IV

A.S-V

A.S- VI

A.S- III

VI Class] (Marks: 20)

A.S-II

Academic

Standard

A.S-I

Questio Numbe							33		
Max, Marks Allotte	_	8	12	8	16	4	80	0	
Marks obtaine									
Grade									
Instruc	ctions : 1. Ch	oose the c	correct ans	wer and wri	te its lette	er in the l	oracke	ets.	
	2. Ea	ch questio	on carries	1 mark.			20x1=20		
14.	Columbus sto	opped at th	e Isla	nd near Amer	ica.		[	]	
	A) Caribean	B) Philli	ppines C)	Andaman D	) Java				
15.	Prakasam bai	rrage was c	onstructed	in the year.			[	]	
	A) 1845	B) 1850	C) 1	1851 D	) 1853				
16.	Humpedoxer	n found in -	cave	2.			[	]	
	A) Eddulavala	ıgundu	B) A	Ajanta					
	C) Rock		D) l	Nandipadu					
17.	The village H	eadman dr	ive their aut	hority from th	e village		[	]	
	A) GodB) Pa	nch (	C) Women	D) Patla					
18.	Modern Dist	ricts of Pat	na and Gay	a were in	-		[	]	
	A) Magadha	B) Kosa	ala C)	VajjiD) Malla					

					SET -	·
19.	The common	symbols which v	will be used in th	ne maps are called	[	]
	A) Land mark	as B) Co	ventional symbo	ols		
	C) Pictures	D) Dir	rections			
20.	The crop exte	The crop extensiverly grown in Krishna District.				]
	A) Wheat	B) Red gram	C) Paddy	D) Chillies		
21.	Jana is a word	l from.			[	]
	A) Greek	B) Persian	C) Urdu	D) Sanskrit		
22.	In Andhra Pra	ndesh, we have th	nese tribes.		[	]
	A) Chenchus B) Kondareddys			dys		
	C) Gonds, Koyas D)All					
23.	The lands wit	The lands with very Gentle slopes are called				]
	A) Plateau	B) Plain	C) Hills D) Pe	aks		
24.	The other nar	The other name of Kuru was				]
	A) Puru	B)Avanthi	C) Kanipili	D) Odissa		
25.	Seshachalam	[	]			
	A) Y.S.R. Ka	dapa	B)Kurnool			
	C)Ananthapur D)Chittoor					
26.	Continent is covered with ice.				[	]
	A) Arctic	B) Antarctic	C) Europe	D) Asia		
27.	Belum caves are in District.				[	]
	A) Kurnool	B) Prakasam	C) Guntur	D) Nellore		
28.	Repre	[	]			
	A) Panch	B) Patla	C) Tribe	D) None		

# SET - II

29.	180º East/West longititude is also called as			]
	A) Equator	B) International date line		
	C) Greenwhich line	D) Indian standard time		
30.	symbols.	The correct order of these	[	]
	A) Pucca Road, Metre gauge	Railway, Kutcha road, Broad	L	J
	guage Railway	<i>3</i> ,		
	B) Broad gauge Railway, kuto gauge Railway	cha road, pucca road, meter		
	C) Broad gauge railway, kutch pucca road	na road, meter gauge Railway,		
	D) Kutcha road, pucca road, F	Broad gauge Railway,meter		
	gauge Railway			
31.	Who is this Anthropologist		[	]
	A) Furer Haimendorf			
	B) Sarat Chandra Roy			
	C) M.N. Srinivas	15		
	D) Panchananmitra			
32.	The Tribals worshipped.		[	]
	A) Plants and animals	B) The gods		
	C) The Universal intelligence	D) Self		
33.	Who implemented 'Swacha Bharat' in India.			
	A) Venkayyanaidu	B) Nara Chandra Badu Naidu		
	C) K. Chandrasekhar Rao	D) Narendra Modi		



